

#### **CRTPA BOARD**

#### MEETING OF TUESDAY, NOVEMBER 21, 2023 AT 1:30 PM

CITY OF TALLAHASSEE COMMISSION CHAMBERS 300 S. ADAMS STREET TALLAHASSEE, FL 32301

#### **MISSION STATEMENT**

"The mission of the CRTPA is to act as the principal forum for collective transportation policy discussions that results in the development of a long range transportation plan which creates an integrated regional multimodal transportation network that supports sustainable development patterns and promotes economic growth."

#### **FINAL AGENDA**

Citizens wishing to provide input at the CRTPA meeting may:

- (1) Provide comments in person at the meeting. Speakers are requested to limit their comments to three (3) minutes; or
- (2) Submit written comments prior to the meeting at <a href="http://crtpa.org/contact-us/">http://crtpa.org/contact-us/</a> by providing comments in the "Email Us" portion of the page before 5:00 p.m. on Monday, November 20. This will allow time for comments to be provided to CRTPA members in advance of the meeting. Comments submitted after this time (up to the time of the meeting) will be accepted and included in the official record of the meeting; or
- (3) Provide live comments during the meeting virtually by registering before 5:00 p.m. on **Monday, November 20** at <a href="http://crtpa.org/contact-us/">http://crtpa.org/contact-us/</a> and noting your desire to provide comments via video in the "Email Us" portion of the page along with the agenda item or issue your wish to discuss. You will be contacted by CRTPA staff and provided with a link to virtually access the meeting and provide your comment during the meeting. Speakers are requested to limit their comments to three (3) minutes.

The public is invited to view the meeting's live broadcast on <a href="https://www.talgov.com/cotnews/wcot.aspx">https://www.talgov.com/cotnews/wcot.aspx</a> or Comcast Channel 13 (WCOT-13).

If you have a disability requiring accommodations, please contact the Capital Region Transportation Planning Agency at (850) 891-8630. The telephone number of the Florida Relay TDD Service is # 711.

"Public Participation is solicited without regard to race, color, national origin, age, sex, religion, disability, or family status. Persons who require special accommodations under the Americans With Disabilities Act, or persons who require translation services (free of charge) should contact the CRTPA Title VI Coordinator, Suzanne Lex, four days in advance of the meeting at 850-891-8627 (Suzanne.Lex@crtpa,ora") and for the hearing impaired, telephone 711 or 800-955-8771 (TDY)."

"La participación pública se solicita sin distinción de raza, color, nacionalidad, edad, sexo, religión, discapacidad o estado familiar. Las personas que requieran adaptaciones especiales en virtud de la Ley de Americanos con Discapacidades, o las personas que requieran servicios de traducción (sin cargo) deben comunicarse con <u>Suzanne Lex, CRTPA Coordinadora del Título VI</u>, al 850-891-8627 <u>Suzanne.lex@crtpa.ora</u>) y para las personas con discapacidad auditiva, teléfono 711 o 800-955-8771 (TDY) cuatro días antes de la reunión.

#### 1. CALL TO ORDER AND ROLL CALL

#### 2. AGENDA MODIFICATIONS

#### 3. Public Comment on Items Not Appearing on the Agenda

This portion of the agenda is provided to allow for public input on general CRTPA issues that are not included on the meeting's agenda. Speakers are requested to limit their comments to three (3) minutes.

#### 4. Consent Agenda

- A. Minutes of the September 19 CRTPA Meeting
- B. CRTPA 2024 Calendar
- C. Regional Trails Project Priority List (PPL) Update
- D. SUN Trails Applications Resolutions of Support
- E. Executive Director's Quarterly Timesheet Approval
- F. Unified Planning Work Program Amendment

#### 5. Consent Items Pulled for Discussion

#### 6. ROLL CALL VOTE AGENDA ITEMS

#### A. Fiscal Year (FY) 2024 - FY 2028 Transportation Improvement Program (TIP) Amendment

This item seeks Board ratification of an amendment to the FY 2024–FY 2028 Transportation Improvement Program (TIP) to include the following project:

• <u>Tallahassee Connection: Sustainable Southside Transit Center 442542-3</u>: (Leon County) Fifteen million in federal grant funding in FY 24 for the construction of the City of Tallahassee's project, the Sustainable Southside Transit Center.

#### 7. CRTPA ACTION

The public is welcome to comment on any discussion item after a motion has been made and seconded. Each member of the public is provided three (3) minutes to address the CRTPA.

#### A. Fiscal Year (FY) 2025 – FY 2029 Draft Tentative Work Program

A presentation on the FY 2025 – FY 2029 Draft Tentative Work Program will be provided by the Florida Department of Transportation, District 3.

#### B. Transportation Alternatives (TA) Program

A discussion related to a proposed update to the evaluation criteria for use in the review of TA applications as well an update applicant guidance related to the maximum amount of funding that may be requested per project application will be provided.

#### C. CRTPA Resolution of Support related to the Town of Havana

This item seeks approval of a resolution to the Florida Department of Transportation related to the CRTPA's support of the Town of Havana's desire to reduce the lanes of US 27 through downtown Havana.

#### D. Election of Chair/Vice Chair

Annually, CRTPA member elect a new Chair and Vice Chair to serve for the upcoming calendar year. Currently, Commissioner Rick Minor and Commissioner Quincee Messersmith hold the CRTPA Chair and Vice Chair positions, respectively.

#### E. Election of MPOAC Representative and Alternate

Pursuant to CRTPA By-Laws, the CRTPA's Metropolitan Planning Organization Advisory Council (MPOAC) representative serves a 3-year term. Currently, Commissioner Mattox serves as MPOAC representative with Commissioner Richardson serving as the alternate.

#### 8. FLORIDA DEPARTMENT OF TRANSPORTATION REPORT

A status report on FDOT activities will be provided.

#### 9. EXECUTIVE DIRECTOR'S REPORT

A status report on CRTPA activities will be provided.

#### 10. CRTPA INFORMATION

- A. Future Meeting Dates
- **B.** Committee Actions
- C. Correspondence
- D. Utilization Report Q4 FY 23

#### 11. <u>ITEMS FROM CRTPA BOARD MEMBERS</u>

This portion of the agenda is provided to allow members an opportunity to discuss and request action on items and issues relevant to the CRTPA.

November 21, 2023



#### AGENDA ITEM 4 A

#### **M**INUTES

Type of ITEM: Consent

The minutes from the September 19, 2023, CRTPA Meeting are provided as **Attachment 1**.

#### **RECOMMENDED ACTION**

Option 1: Approve the minutes of the September 19, 2023, CRTPA Meeting.

#### **ATTACHMENT**

Attachment 1: Minutes of the September 19, 2023, CRTPA Meeting



#### **CRTPA BOARD**

#### MEETING OF TUESDAY, SEPTEMBER 19, 2023 AT 1:30 PM

CITY OF TALLAHASSEE COMMISSION CHAMBERS 300 S. ADAMS STREET TALLAHASSEE, FL 32301

#### **Meeting Minutes**

#### **Members Present:**

Commissioner Rick Minor, CRTPA Chair, Leon County
Commissioner Quincee Messersmith, CRTPA Vice Chair, Wakulla County
Commissioner Kimblin NeSmith, Gadsden County
Commissioner Evelyn Riley Goldwire, Gadsden Municipalities
Commissioner Austin Hosford, Jefferson County
Commissioner David O'Keefe, Leon County
Commissioner Nick Maddox, Leon County
Commissioner Jeremy Matlow, City of Tallahassee
Commissioner Curtis Richardson, City of Tallahassee
Commissioner Dianne Williams-Cox, City of Tallahassee

**Staff Present:** Jack Kostrzewa, CRTPA; Greg Burke, CRTPA; Suzanne Lex, CRTPA; Yulonda Mitchell, CRTPA; Bryant Paulk, FDOT; Donna Green, FDOT; Chris Rietow, ARPC

#### 1. CALL TO ORDER AND ROLL CALL

The meeting was called to order at 1:30 pm with a roll call and introduction of the new Commissioner, Evelyn Riley Goldwire, representing the Gadsden Municipalities.

#### 2. AGENDA MODIFICATIONS

None

#### 3. Public Comment on Items Not Appearing on the Agenda

None

#### 4. Consent Agenda

- A. Minutes of the June 19 CRTPA Meeting
- B. Citizens Multimodal Advisory Committee (CMAC) Appointment
- C. CRTPA Bylaws
- D. Executive Director's Timesheets
- E. Executive Director's Evaluation
- F. Extension of Professional Services Agreement Legal Services
- G. Amendment to the FY 2023 FY 2024 Unified Planning Work Program

Board Action: Commissioner Richardson made a motion to approve the consent agenda. Commissioner O'Keefe seconded the motion, and the motion was unanimously passed.

#### 5. Consent Items Pulled for Discussion

CRTPA Attorney Thornton Williams noted Agenda Item 4.C CRTPA Bylaws must have an independent vote by the Board.

Board Action: Commissioner Richardson made a motion to approve the CRTPA Bylaws. Commissioner Messersmith seconded the motion, and the motion was unanimously passed.

#### 6. ROLL CALL VOTE AGENDA ITEMS

A. Fiscal Year (FY) 2023 – FY 2027 & FY 2024 – FY 2028 Transportation Improvement Program (TIP) Amendment Ratification

This item seeks Board ratification of a roll-forward amendment to the FY 2023– FY 2027 and to the FY 2024– FY 2028 Transportation Improvement Programs (TIPs) to reflect the following:

- CR 268/Adams St. from CR 274 Martin Luther King Jr Blvd. to Clark St. (Project No. 436992-1) (Gadsden County): Provide \$627,615 in funding in FY 23/24 for the construction of a five-foot wide sidewalk on the west side of the road.
- Amend Appendix F (Eastern Federal Lands Information) of the TIP to include information related to replacing the boardwalks on the St. Marks Wildlife Refuge Plum Orchard Pond Trail Boardwalks (Wakulla County) in FY 27 (\$1,576,883.24).

Board Action: Commissioner Nesmith made a motion to ratify the Fiscal Year (FY) 2023 – FY 2027 & FY 2024 – FY 2028 Transportation Improvement Program (TIP) Amendment. Commissioner O'Keefe seconded the motion. A roll call vote was conducted, and the motion was unanimously passed.

#### 7. CRTPA ACTION

The public is welcome to comment on any discussion item after a motion has been made and seconded. Each member of the public is provided three (3) minutes to address the CRTPA.

#### A. CRTPA Fiscal Year (FY) 2022 Financial Statements

A presentation on the findings of the annual audit of the CRTPA will be provided.

Ms. Lex stated this was the fourth year working with the consultant James Moore & Company. She noted CRTPA was considered a low-risk Agency and CRTPA has no findings this year. Ms. Lex introduced Mr. Ben Clark, James Moore & Company.

Mr. Ben Clark, CPA, James Moore & Company, provided information on the CRTPA Annual Audit — Fiscal Year 2022 Financial Statements. Mr. Clark provided an overview of the audit process and explained the required communications in relationship to the Financial Statements. He noted there were no significant or uncorrected audit adjustments for this year and there were no difficulties performing the audit for this year. Next, he discussed the audit reports and provided an overview of the Report on Financial Statements. Mr. Clark next discussed the Report on Internal control and compliance and noted there were no material weaknesses. He discussed the Report on Compliance for Major Federal programs and noted there was unmodified opinion on this report as well. Next, the Independent Accountant's Examination Report was presented, and he noted the CRTPA was found to be complying with this grant. Lastly, Mr. Clark discussed the management letter required by the Auditor General. He noted that there was a recommendation for the CRTPA to work to reconcile the Grant Revenue with the expenditures more frequently.

Board Action: Commissioner O'Keefe made a motion to approve the CRTPA Fiscal Year (FY) 2022 Financial Statements. Commissioner Messersmith seconded the motion, and the motion was unanimously passed.

**B.** SR 267 (Bloxham Cutoff Shared-Use Trail) Shared-Use Trail Feasibility Study
A feasibility study evaluating the SR 267 corridor between Wakulla Springs State Park and the St. Marks Trail for the addition of a shared-use trail has been developed for Board approval.

Mr. Kostrzewa introduced the consultant from Halff & Associates.

Mr. Gary Phillips, Halff Associates, provided information on the SR 267 Trail Feasibility Study stating the study initially started in August of 2022. He stated the study assessed the ability to construct a shared-use path along SR 267, also known as Bloxham Cutoff, between the Edward Ball Wakulla Springs State Park and the St. Marks Trail. Mr. Philips discussed the existing conditions, environmental characteristics, design criteria and recommendations, and finally the alternatives analysis. He stated that four alternatives were developed and presented to the CRTPA committees.

Mr. Phillips noted the off-system options had potential for environmental concerns and additional cost, therefore alternatives 3 and 4 were not recommended for the trail. The four alternatives developed are as follows:

- Alternative 1: Wakulla Park Service Road/North Side of SR 267 from the service road the trail
  would then cross SR 267 to the north side and connect to the Rosa Shingles Trailhead. From the
  Rosa Shingles Trailhead, the trail would continue east on the north side of SR 267 right-of-way
  until connecting to the St. Marks Trail.
- Alternative 2: Park Service Road/South Side of SR 267 From the service road the trail would then continue east along SR 267 right-of-way until connecting to the St. Marks Trail. This would require crossing Shadeville Road at the intersection with SR 267.
- Alternative 3: Park Service Road/North Side Off-System From the service road the trail would then cross SR 267 to the north side and connect to the Rosa Shingles Trailhead. The trail would then turn north and east with State Forest property until connecting back to the north side of SR 267 near the Wakulla State Forest Ranger Station. The trail would continue on the north side of SR 267 until connecting to the St. Marks Trail.
- Alternative 4: Park Service Road/South Side Off-System From the service road the trail would then continue east along SR 267 right-of-way until turning south and following the eastern perimeter of Wakulla Springs State Park property. The trail would then head east until reaching the Electric transmission easement where the trail would head north until reaching SR 267. The trail would then follow along the southside of the SR 267 until crossing Shadeville road and connecting to the St. Mark's trail.

Lastly, Mr. Phillips discussed the public engagement for the project. He stated after the development of the alternatives, the CRTPA held a public meeting at the Wakulla Springs State Park Lodge to receive input from the public and answer questions relating to the project.

Next steps, include the design phase of the project which is scheduled to begin in January 2024. Mr. Phillips noted the construction of the project has not been funded. He informed the Board the project was added to the FDEP Priority Trail system earlier in 2023 and the next funding cycle of the SUN Trails is released in the fall 2023 and that CRTPA staff is planning to apply for construction funding through the program.

Board Action: Commissioner Richardson made a motion to approve the SR 267 (Bloxham Cutoff Shared-Use Trail) Shared-Use Trail Feasibility Study. Commissioner Messersmith seconded the motion, and the motion was unanimously passed.

#### C. CRTPA Fiscal Year (FY) 2024 Budget

The CRTPA's budget for Fiscal Year 2024 has been developed for discussion and approval. This discussion will include the proportional share payments.

Ms. Lex introduced the CRTPA 2024 Budget. She noted the Computer Services line item was increased to purchase additional software capabilities for an internal platform for CRTPA and the law enforcement partners in the region. This will provide trip data, safety data and allow for real-time speed data for law enforcement.

Board Action: Commissioner O'Keefe made a motion to approve the CRTPA Fiscal Year (FY) 2024 Budget. Commissioner Richardson seconded the motion, and the motion was unanimously passed.

#### D. Project Priority List (PPL) Amendment

The Regional Trails Project Priority List has been revised for review and approval.

Ms. Lex introduced the Project Priority List Amendment and noted that this was a request to amend the Regional Mobility Plan Regional Trails PPL. She stated the amendment involves the US 90 Multi Use Trail (from SR 12 in Quincy to west of Chattahoochee) for inclusion on the CRTPA's priority list. Ms. Lex stated this project was currently a Department of Environmental Protection's Priority Trail and included on the SUN Trails network.

Board Action: Commissioner Nesmith made a motion to approve the Project Priority List Amendment. Commissioner Williams-Cox seconded the motion, and the motion was unanimously passed.

#### E. CRTPA Reapportionment Plan & Metropolitan Planning Boundary

A discussion of the CRTPA's Reapportionment Plan and Metropolitan Planning Boundary will be provided.

Mr. Kostrzewa discussed the CRTPA Reapportionment Plan & Metropolitan Planning Boundary. Mr. Kostrzewa stated as a part of the census, thee CRTPA must development an apportionment plan. He discussed the population changes and noted that there was not a major change to the region. As a result, Mr. Kostrzewa stated the recommendation made by staff was to have the board voting percentages remain the same.

Board Action: Commissioner Richardson made a motion to approve the CRTPA Reapportionment Plan and Metropolitan Planning Boundary. Commissioner Williams-Cox seconded the motion, and the motion was unanimously passed.

#### 8. FLORIDA DEPARTMENT OF TRANSPORTATION REPORT

Mr. Paulk updated the Board on a project on Capital Circle from Apalachee Parkway to Park Avenue. He noted a construction start date would be in January 2024 and that public involvement should occur in December 2023.

Commissioner Williams-Cox requested the School Boards be included in the information regarding the project, so that parents and the school's transportation department was aware of the project.

Commissioner Matlow asked about West Pensacola Street with the trash and illegal dumping on the corridor. Mr. Paulk stated the Department would investigate the issue on the corridor and make adjustments if necessary.

Commissioner Bill Proctor provided comments at the meeting. He discussed US 319 South and stated Leon County made a commitment to four-lane Crawfordville Road. He noted that portions of the four-lane of the corridor were complete in Wakulla County. Additionally, he discussed the need to improve the Adams Street corridor to reach the State Capitol.

#### 9. EXECUTIVE DIRECTOR'S REPORT

Mr. Kostrzewa discussed the applications for the SUN Trails program. He stated those applications would be for SR 267 Trail, Havana Trail, and US 90 West Trail. Ms. Lex noted the Department of Environmental Protection would be holding a ride event as a kickoff to Mobility Month in October at the St Marks Trail Head. Furthermore, she noted the CRTPA would be provided free helmet fitting and providing free helmets at the event.

#### 10. CRTPA INFORMATION

- A. Future Meeting Dates
- **B.** Committee Actions
- C. Utilization Report Q4 FY 23
- D. Correspondence

#### 11. ITEMS FROM CRTPA BOARD MEMBERS

Commissioner Williams-Cox briefly discussed and requested an update on bringing passenger rail to Tallahassee. Commissioner Minor discussed the restoration of passenger rail. He noted Alabama, Mississippi and Louisiana are members of the Southern Rail Commission (SRC) and that they have been working with the Federal Government to restore the rail. Commissioner Minor stated Florida should join the SRC and figure out a connection from Mobile to Tallahassee then to Jacksonville. Commissioner Williams-Cox discussed the Brightline service and stated this area should join the SRC and get a better understanding of the hurdles and moving forward with having passenger in this area.

Commissioner Richardson discussed the upcoming agenda for the Blueprint Intergovernmental Agency and discussed the North Monroe Gateway project. He noted the citizens committee suggested the project be extended from I-10 to Fred George Road and that the cost for the extension of the project would be approximately 15 million dollars. Commissioner Richardson requested that the gateway be added to the CRTPA's priorities. Autumn Calder with the Blueprint Intergovernmental Agency stated that the project limits are currently from 7<sup>th</sup> Avenue to I-10. Ms. Calder stated the IA Advisory Committee request additional information on extending the project north of I-10. She stated the infrastructure improvements would be made along the FDOT right-of-way and that improvements would include sidewalks and

medians along the corridor. Commissioner Richardson asked the process for adding this amendment include this project. Ms. Lex stated the Board could direct staff to amend the Bike Ped PPL and the amended PPL would be submitted to FDOT for a request for funding. Attorney Williams noted the Board would have to direct staff to add the item to the agenda for the next meeting and provide proper public notice. Mr. Burke stated the Congestion Management Plan is scheduled to be before the board at the November meeting. He noted the High Injury Network included Monroe Street.

#### 12. ADJOURNMENT

Meeting was adjourned at 2:33 pm.



#### AGENDA ITEM 4 B

#### **2024 MEETING CALENDAR**

Type of ITEM: Consent

#### **STATEMENT OF ISSUE**

The 2024 CRTPA Meeting Calendar has been developed for board adoption.

#### **RECOMMENDED ACTION**

Option 1: Approve the 2024 CRTPA Meeting Calendar.

Meeting Date	Meeting Type	Location
Jan 16 (Tuesday)	Retreat	9:00 AM-1:00 PM
		Location: TBD
Feb 19 (Monday)	Board Meeting	Tallahassee City Hall, Commission Chambers,
		2 <sup>nd</sup> Floor, 1:30 pm – 4:00 pm
Mar 18 (Monday)	Board Meeting	Tallahassee City Hall, Commission Chambers,
		2 <sup>nd</sup> Floor, 1:30 pm – 4:00 pm
Apr 16 (Tuesday)	Board Meeting	Tallahassee City Hall, Commission Chambers,
		2 <sup>nd</sup> Floor, 1:30 pm – 4:00 pm
May 21 (Tuesday)	Board Meeting	Tallahassee City Hall, Commission Chambers,
		2 <sup>nd</sup> Floor, 1:30 pm – 4:00 pm
Jun 17 (Monday)	Board Meeting	Tallahassee City Hall, Commission Chambers,
		2 <sup>nd</sup> Floor, 1:30 pm – 4:00 pm
Sept 17 (Tuesday)	Board Meeting	Tallahassee City Hall, Commission Chambers,
		2 <sup>nd</sup> Floor, 1:30 pm – 4:00 pm
Oct 15 (Tuesday)	Board Meeting	Tallahassee City Hall, Commission Chambers,
		2 <sup>nd</sup> Floor, 1:30 pm – 4:00 pm
Nov 25 (Monday)	Board Meeting	Tallahassee City Hall, Commission Chambers,
		2 <sup>nd</sup> Floor, 1:30 pm – 4:00 pm
Dec 17 (Tuesday)	Board Meeting	Tallahassee City Hall, Commission Chambers,
		2 <sup>nd</sup> Floor, 1:30 pm – 4:00 pm



## CRTPA AMENDED FISCAL YEAR 2025 – 2029 REGIONAL TRAILS PROJECT PRIORITY LIST

Type of ITEM: Consent

#### **STATEMENT OF ISSUE**

The purpose of this item is to discuss and approve an amendment to the project limits for Project Priority No. 3, Tallahassee to Havana Multi-Use Trail, on the CRTPA's Adopted Fiscal Year (FY) 2025 - FY 2029 Roadway Regional Trails Project Priority List (PPL). In addition, an amendment to Project Priority No. 6 on the Regional Trails PPL is presented for approval. As proposed, Project Priority No. 6 is expanded to include two new segments, the Southwood Connector and the Tram Road Connector. (Attachment No. 1).

#### **COMMITTEE ACTION**

At the November 7, 2023 meetings, the Technical Advisory Committee and the Citizens Multi-Modal Advisory Committee reviewed the item and recommended the Board approve the revised project limits for Project Priority No. 3, Tallahassee to Havana Multi-Use Trail, on the Regional Trails PPL. The addition of the Southwood Connection segments will be presented at their next regularly scheduled meeting.

#### **BACKGROUND AND ANALYSIS**

Annually the CRTPA adopts Project Priority Lists (PPLs) for which the agency is seeking transportation funding. The lists provide the Florida Department of Transportation (FDOT) guidance as that agency proceeds with development of the Annual State Work Program. At the June 19, 2023 CRTPA Meeting, the Board approved the Regional Trails PPL. Subsequent to the meeting, the Florida Legislature approved additional funding for Florida Department of Transportation's Shared Use Non-Motorized Trails (SUN Trails) program. FDOT announced that applications for this supplementary SUN Trails funding would be accepted through December of 2023.

This item seeks to revise the limits for the Tallahassee to Havana Multi-Use Trail project. As amended, the western termini is SR 12 at Salem Road in Gadsden County. To the east the project limits are extended to include a segment in Leon County, with the termini at the eastern trail head parking for the Orchard Pond Greenway Leon County. (Attachment No. 2). This segment of the regional network is identified as a Priority Project on the Florida Department of Environmental Protections (FDEP) Greenways and Trails map as a Land Trail Priority Corridor (Attachment No. 3). The revised limits are consistent with the CRTPA's application for funding through the SUN Trails.

With this proposed amendment Project Priority No. 6 is expanded to include two segments, which would connect to the Southwood area. The first segment, the Tram Connector, is on Tram Road from Capital Circle SW to Four Oaks Boulevard. The second segment, the Southwood Connector, is from Tram Road and Four Oaks Boulevard to US 27, Apalachee Parkway at Sutor Road. The final segment already listed and now identified as the Apalachee Connector, is from Sutor Road to Conner Boulevard on US 27, Apalachee Parkway. (Map to be Provided)

#### **NEXT STEPS**

Following Board approval, the Regional Trail PPL reflecting the revised projects is transmitted to the FDOT District 3. An application to fund the Design phase of the Tallahassee to Havana project will be submitted by the CRTPA to the FDOT SUN Trail Program this Fall. The City of Tallahassee will be submitting SUN Trails applications for the Tram Road and Southwood Connector Segments.

#### **RECOMMENDED ACTION**

Option 1: Approve the amendment to the project limits for Project Priority No. 3, Tallahassee to Havana Multi-Use Trail, on the CRTPA's Adopted FY 2025 - FY 2029 Regional Trails Project Priority List, and the amendment to Project Priority No. 6 to include two new segments, the Tram Road Connector and the Southwood Connector. (Recommended)

Option 2: Board Discretion.

#### **ATTACHMENTS**

Attachment 1: Amended FY 2025 - FY 2029 Regional Trails PPL (September 2023)

Attachment 2: Project Location Map Project Priority No. 3

Attachment 3: FDEP Greenways and Trails Land Trail Priority Corridor Map Project Priority No. 3

### <sup>2</sup>RMP Regional Trails Fiscal Year 2025 - Fiscal Year 2029

**Capital Region Transportation Planning Agency** 

**Amended Project Priority List: CRTPA Meeting 11/21/23** 

PRIORITY NO.	PROJECT NAME AND LIMITS		¹PHASE	& FUNDIN	G PROGRA	MMED		LENGTH IN MILES	COUNTY	NEXT PROJECT PHASE	COST ESTIMATE OF PHASE	NOTES	
		PHASE	FY 24	FY 25	FY 26	FY 27	FY 28						
1	US 90 Multiuse Trail	PD&E	\$1.52 M	-	-	-	-			`		The <u>US 90 Multi-Use Trail FS was</u> approved May 17, 2022. Design cost	
	Pedrick Road to Leon County	Line at Lake	Miccosukee	?	<sup>2</sup> W	PN 451044-	·2	9.7	Leon	PE	\$	estimates developed once PD&E is at	
	Leon County Line at Lake Mic	ccosukee to t	he Monticel	lo Trail	(U	NFUNDED)		10.5	Jefferson	PD&E		60%.	
	Bloxham Cutoff Road (SR 267) Multiuse Trail	PE	\$630,000	-	-	-	-	4.78	Wakulla	CST	\$	SR 267 Multi-Use Trail FS finalized in Fall 2023. Construction cost estimate	
	Wakulla Springs State Park to	o the St Mar	ks Trail		WP	N 410172-2						at 60% design.	
3	Tallahassee to Havana Trail	-	-	-	-	-	-	6.5	Leon & Gadsden	PE	\$	The Tallahassee to Havana Trail FS	
	Eastern trail head of Orchard	l Pond Green	ıway (Leon C	Co.) to SR 12	? at Salem R	oad (Gadsd	len Co.)					was approved November 21, 2022.	
<u>4</u>	US 90 Multiuse Trail								Gadsden	<u>FS</u>		Segment is a Priority Corridor on the <sup>2</sup> FGTS Maps.	
	SR12 in Quincy to the Jackson	n County Line	2										
5	Welaunee Greenway	CST	\$2 M	-	-	-	-	-	Leon			Per <sup>2</sup> BPIA the <u>project</u> tentatively	
	Miccosukee Greenway to Centerville Road											funded in FY 2024 for construction.	
	Bannerman Rd Multi-use Trail	CST	\$2.9 M	1	1	-	-	-	Leon			Per <sup>2</sup> BPIA the <u>project</u> tentatively	
	Quail Commons Drive to Mer	ridian Rd										funded in FY 2024 for construction.	
	Orchard Pond Multi-use Trail	CST	\$1.85 M	-	-	-	-	1.5	Leon			Per <sup>2</sup> BPIA the <u>project</u> tentatively	
	Meridian to Phipps Toll Road	l Trailhead										funded in FY 2024 for construction.	
			<sup>1</sup> PROJE	CT PHASES								<sup>2</sup> ACRONYM	

Feasibility Study (PD&E) Project Development & Environmental

(PE) Design (ROW) Right-of-Way (CST) Construction (CEI)

Construction Engineering and Inspection

FDOT - Florida Department of Transportation FGTS - Florida Greenways and Trails System **BPIA - Blueprint Intergovernemntal Agency** WPN - FDOT Work Program Number RMP - CRTPA's 2045 Regional Mobility Plan

Page 1 of 1

## <sup>2</sup>RMP Regional Trails Fiscal Year 2025 - Fiscal Year 2029

PRIORITY NO.	PROJECT NAME AND LIMITS		<sup>1</sup> PHASE	& FUNDIN	G PROGRA	MMED		LENGTH IN MILES	COUNTY		COST ESTIMATE OF PHASE	NOTES
		PHASE	FY 24	FY 25	FY 26	FY 27	FY 28					
	Tram Road Connector Trail							<u>0.5</u>	<u>Leon</u>	<u>CST</u>	<u>\$</u>	SUN Trails Application by the COT
	Capital Circle SW to Four Oaks	Blvd.										
6	Southwood Connector Trail							<u>4.5</u>	<u>Leon</u>	PE/CST	<u>\$</u>	SUN Trails Application by the COT
	Tram Rd at Four Oaks to US 2	7 at Sutor Ro	<u>oad</u>									
	Apalachee Connector Trail	-	-	-	-	-	-	0.6	Leon	PE	\$	
	Sutor Road to Conner Blvd											
	Monticello Trail Extension FL GA Parkway (US 19)	ı	-	-	-	-	-	2.7	Jefferson	PE	1.37 M	
	David Rd (CR 57A) to Martin R	d										
	Forest Trail North Springhill Rd	-	-	-	-	-	-	5.2	Leon	FS	\$	
	Trout Pond to Lake Henrietta											
	Nature Coast Multiuse Trail			-	-	-	-	14	Wakulla Jefferson	PD&E	\$	
	Lighthouse Rd to Taylor Co Lii	ne										
	(FS) (PD&E) (PE)	Feasibility		CT PHASES & Environn	nental		nstruction	Engineering	and Inspec	tion	FGTS - Floric COT - City of BPIA -Interg WPN - FDOT	ACRONYM ida Department of Transportation da Greenways and Trails System f Tallahassee overnmental Agency Work Program Number A's 2045 Regional Mobility Plan

## CRTPA Region - Land Trails Priorities Network

SUN Trails Application Trails in RED

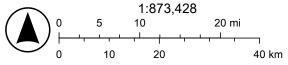


#### 10/24/2023

Florida Greenways and Trails System - Land Trail Priorities - Land Trail Priorities

Florida National Scenic Trail Corridor

Land Trail Priority Corridor



Tallahassee-Leon County GIS, FDEP, Esri, HERE, Garmin, SafeGraph, FAO, METI/NASA, USGS, EPA, NPS, Esri, USGS

#### Florida Greenways and Trails: Priority and Opportunity Land Trail Corridor





November 21, 2023



## CRTPA SUN TRAILS APPLICATIONS RESOLUTIONS OF SUPPORT

Type of ITEM: Consent

#### **S**TATEMENT OF **I**SSUE

This item seeks Board approval of resolutions (provided as *Attachments 1 & 2*) related to the CRTPA's Shared-Use Non-Motorized Trail Program (SUN Trails) applications for the following two (2) trail projects in the CRTPA region: <u>US 90 West Trail (Gadsden County)</u> and the <u>Tallahassee to Havana Trail</u> (Gadsden & Leon counties).

#### **RECOMMENDED ACTION**

Option 1: Approve resolutions of support related to the CRTPA's submittals of SUN Trails

applications for the US 90 West Trail (Gadsden County) and the Tallahassee to

Havana Trail (Gadsden & Leon counties).

#### **B**ACKGROUND

The Shared-Use Nonmotorized (SUN) Trail program provides funding for the development of a statewide system of interconnected paved multi-use trails (SUN Trail network) for bicyclists and pedestrians, physically separated from the road. The SUN Trail network is a refined version of the Florida Greenways and Trails System (FGTS) Plan's Land Trail Priority network.

In order to be eligible for funding, projects must be included on the FGTS Land Priority network. Within the CRTPA region, a number of trails are included on the FGTS Land Priority network (see *Attachment 3*), including the US 90 West Trail (Gadsden County) and the Tallahassee to Havana Trail (Gadsden & Leon counties).

Recently, the Shared-Use Non-Motorized Trail Program, managed by FDOT, initiated a call for application for SUN Trails funding consideration. The applications, due on December 20, include a requirement that letters or resolutions of support be provided from various entities such as a county(s), municipality(s), or agency(s).

To that end, the CRTPA is developing applications for funding consideration associated with this funding cycle for several trails in the region and staff is seeking resolutions of support from the CRTPA Board.

Specifically, SUN Trails applications are being developed for the following trail projects in the CRTPA region:

- <u>US 90 West Trail</u> The US 90 West Trail is approximately 21 miles in length and largely follows the US 90 corridor in Gadsden County. The trail's eastern terminus is SR 12 at the Quincy Bypass (Julia Monroe Woodward Highway) with the western terminus located in Chattahoochee (at the Gadsden/Jackson County line).
- <u>Tallahassee to Havana Trail\*</u> This approximately 10-mile trail provides a connection between Tallahassee and Havana. The feasibility study, approved by the CRTPA at the <u>November 15</u>, 2022 meeting, evaluated the potentiality to construct a multi-use trail between the Orchard Pond Parkway in Leon County and Salem Road in Gadsden County. \*Note: Two (2) separate SUN Trails applications are being developed for this project (one for the Gadsden County portion of the trail and one for Leon County portion), as follows:

Gadsden County Segment – The CRTPA is applying for SUN Trails funding for the design and construction phases of this segment.

Leon County Segment – The CRTPA is applying for SUN Trails funding for the Project Development & Environment (PD&E) Study and design phases of this segment.

NOTE: The CRTPA is also applying for SUN Trails construction funding for the <u>SR 267 Trail</u>, with a resolution of support adopted by the CRTPA at the September 19 meeting.

#### **NEXT STEPS**

Upon approval, CRTPA staff will incorporate the resolutions of support into the application packages.

#### **OPTIONS**

Option 1: Approve resolutions of support related to the CRTPA's submittals of SUN Trails

applications for the US 90 West Trail (Gadsden County) and the Tallahassee to

Havana Trail (Gadsden & Leon counties).

(Recommended)

Option 2: CRTPA Board Discretion

#### **ATTACHMENTS**

Attachment 1 - US 90 West Resolution

Attachment 2 - Tallahassee to Havana Resolution

Attachment 3 - FDEP Land Priorities Map (CRTPA region)

#### **CRTPA RESOLUTION 2023-11-4D1**

# A RESOLUTION OF THE CAPITAL REGION TRANSPORTATION PLANNING AGENCY (CRTPA) SUPPORTING A SUN TRAILS APPLICATION FOR FUNDING A FEASIBILITY STUDY OF THE US 90 WEST TRAIL

**WHEREAS,** the purpose of the Capital Region Transportation Planning Agency is to "Create an integrated regional multimodal transportation network that provides the most options for moving people and goods economically, effectively and safely while protecting the environment, promoting economic development and maintaining a high quality of life with sustainable development patterns"; and

WHEREAS, the US 90 West Trail (Quincy to Chattahoochee) is an integral link in the Florida Department of Environmental Protection's Greenways & Trails System Plan and is a Priority Corridor on the SUN Trails Network; and

**WHEREAS,** the development of the US 90 West Trail will continue the expansion of the regional trail system and provide safety economic benefits; and

WHEREAS, the US 90 West Trail is a priority on the CRTPA's Regional Trail Priority Project List; and

**WHEREAS,** the next step in the development of the US 90 West Trail is development of a feasibility study in Fiscal Year 2025.

#### NOW, THEREFORE LET IT BE RESOLVED BY THE CAPITAL REGION TRANSPORTATION PLANNING AGENCY THAT:

The CRTPA supports the submission of an application to the SUN Trails Program seeking funding for the development of a feasibility study for the US 90 West Trail connecting Quincy to the Chattahoochee in Gadsden County.

Passed and duly adopted by the Capital Region Transportation Planning Agency on this 21st day of November 2023.

Capital Region Transportation Planning Agency	
Ву:	<u> </u>
Rick Minor, Chair	
	Attest
	Ву:
	Greg Slay, Executive Director

#### **CRTPA RESOLUTION 2023-11-4D2**

# A RESOLUTION OF THE CAPITAL REGION TRANSPORTATION PLANNING AGENCY (CRTPA) SUPPORTING A SUN TRAILS APPLICATION FOR FUNDING THE TALLAHASSEE TO HAVANA TRAIL

**WHEREAS,** the purpose of the Capital Region Transportation Planning Agency is to "Create an integrated regional multimodal transportation network that provides the most options for moving people and goods economically, effectively and safely while protecting the environment, promoting economic development and maintaining a high quality of life with sustainable development patterns"; and

**WHEREAS,** the Tallahassee to Havana Trail is an integral link in the Florida Department of Environmental Protection's Greenways & Trails System Plan and is a Priority Corridor on the SUN Trails Network; and

**WHEREAS,** the development of the Tallahassee to Havana Trail will continue the expansion of the regional trail system and provide safety and economic benefits; and

WHEREAS, the Tallahassee to Havana Trail is a priority on the CRTPA's Regional Trail Priority Project List; and

**WHEREAS,** the CRTPA has completed the Tallahassee to Havana Feasibility Study indicating the available right-of-way in which to construct a trail and strong regional public support of the trail.

#### NOW, THEREFORE LET IT BE RESOLVED BY THE CAPITAL REGION TRANSPORTATION PLANNING AGENCY THAT:

The CRTPA supports the submission of an application to the SUN Trails Program seeking various funding phases for the Tallahassee to Havana Trail connecting Tallahassee to the Havana in Gadsden and Leon counties.

Passed and duly adopted by the Capital Region Transportation Planning Agency on this 21st day of November 2023.

Capital Region Transportation Planning Agency	
Ву:	<u> </u>
Rick Minor, Chair	
	Attest
	Ву:
	Greg Slay, Executive Director

## CRTPA Region - Land Trails Priorities Network

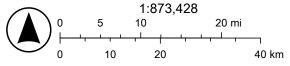
SUN Trails Application Trails in RED



Florida Greenways and Trails System - Land Trail Priorities - Land Trail Priorities

Florida National Scenic Trail Corridor

Land Trail Priority Corridor



Tallahassee-Leon County GIS, FDEP, Esri, HERE, Garmin, SafeGraph, FAO, METI/NASA, USGS, EPA, NPS, Esri, USGS



### **EXECUTIVE DIRECTOR'S QUARTERLY TIMESHEETS APPROVAL**

Type of Item: Consent

#### **STATEMENT OF ISSUE**

This item seeks Board approval of the Executive Director's timesheets for the last fiscal quarter (July 1, 2023, through September 30, 2023).

#### RECOMMENDED ACTION

Option 1: Approve Executive Director's timesheets for the period July 1, 2023, through September 30, 2023.

#### BACKGROUND

The Florida Department of Transportation (FDOT) annually evaluates and certifies the CRTPA program activities. A component of the certification review is monitoring fiscal records and procedures. One monitoring item requested is documentation that the Board or the Executive Committee has approved the Executive Director's timesheets.

As a result, staff is seeking Board approval of Greg Slay's timesheets for the most recent fiscal quarter (July 1, 2023, through September 30, 2023).

#### **OPTIONS**

Option 1: Approve Executive Director's timesheets for the period of July 1, 2023, through

September 30, 2023. (Recommended)

Option 2: CRTPA Board Discretion.

#### **ATTACHMENTS**

Attachment 1: Greg Slay Timesheets for July 1, 2023, through September 30, 2023.

Employee Name Greg Slay

Employee Number 14156
Department CRTPA

CRTPA VACATION, SICK, HOLIDAY OR OTHER TIME SHOULD BE LISTED UNDER THE ADMIN TASK

Payroll Date 07/21/23

Payroll Range 07/03/23 thru 07/14/23

		Task 1.0	Task 2.0	Task 3.0	Task 4.0	Task 5.0	Task 6.0	Task 7.0
		Admin	Data	LRP	SRP	Mobility	Public	Special
Day	Date		Collection			Planning	Inv.	Projects
		701	989	703	990	706	705	995
Mon	07/03/23	8						
Tues	07/04/23	8						
Wed	07/05/23	2		2		2		2
Thurs	07/06/23	2		2	2	1		1
Fri	07/07/23	1		3		2		2
Mon	07/10/23	1		4	1	2		
Tues	07/11/23	2		1	2	2		1
Wed	07/12/23	1		3	1	3		
Thurs	07/13/23	2		2	4			
Fri	07/14/23	4		2				2

Hours	Activity
8	Personal leave
8	Holiday
8	Admin, Apportionment Plan, regional trails, CMP, SRTS, Telecommuting Study, Freight Study
8	Admin, audit, census data, Apportionment Plan, TIP, CMP, SS4A
8	MPOAC, census data, Apportionment Plan, legislative review,
8	Admin, Apportionment Plan, TIP, Bike Working Group
8	Admin, Apportionment Plan, Dale Allen, Telecommuting Study - FAMU
8	Admin, SIS Designation, PPLs, HIN, CMP
8	Admin, Apportionment Plan, FDOT Priorities meeting
8	Personal leave, Apportionment Plan, SRTS

EMP NAME:	Greg Slay	PAYROLL DATE:	7/21/23	
EMP#	14156	DATE RANGE:	7/3/23	7/14/23
DEPT:	460101			
		CRTPA EMPLOY	EE TIME SHEET	
DAY	DATE	VACATION HOURS	SICK HOURS	OTHER LEAVE
Mon	7/3/23	8		
Tues	7/4/23			8-H
Wed	7/5/23			
Thurs	7/6/23			
Fri	7/7/23			
Mon	7/10/23			
Tues	7/11/23			
Wed	7/12/23			
Thurs	7/13/23			
Fri	7/14/23	4		
Comments:				
in accordance	with his/her job red			July 14, 2023
EMPLOYEE SIG	GNATURE			DATE
APPROVED BY	,			DATE
PAYROLL CLE	RKS SIGNATURE			DATE
For Payroll Cle Paid Holiday Personal Leav Sick Leave Administrative Catastrophic L Wellness Leav Floating Holida Personal Day	ve Leave Leave ve			
TOTAL  This record is m		istrative purposes only and does no	ot in any way impact the em	ployees

Employee Name Greg Slay
Employee Number 14156 Department

CRTPA VACATION, SICK, HOLIDAY OR OTHER TIME SHOULD BE LISTED UNDER THE ADMIN TASK

08/04/23 Payroll Date

Payroll Range

07/17/23 thru 07/28/23

		Task 1.0	Task 2.0	Task 3.0	Task 4.0	Task 5.0	Task 6.0	Task 7.0
		Admin	Data	LRP	SRP	Mobility	Public	Special
Day	Date		Collection			Planning	Inv.	Projects
		701	989	703	990	706	705	995
Mon	07/17/23	2	1	2	2			1
Tues	07/18/23	4	1	2				1
Wed	07/19/23	8						
Thurs	07/20/23	2		1	2			3
Fri	07/21/23	8						
Mon	07/24/23	8						
Tues	07/25/23	4	2	2				
Wed	07/26/23	8						
Thurs	07/27/23	6			2			
Fri	07/28/23	8						
		•	•		•		•	

Hours	Activity
8 8 8 8	Admin, Finance, U-SDK, FDOT Funding, CMP, Telecommuting Study MPOAC P&T, crash data, Apporionment Plan, Telecommuting Study MPOAC P&T Admin, Finance, Census data, SS4A, SRTS Personal Leave
8 8 8 8	Personal leave Personal leave, U-SDK, Apportionment Plan FMPP Admin, MPOAC, PPLs MPOAC

EMP # 14156   DATE RANGE: 7/17/23   7/28/23		Greg Slay	PAYROLL DATE:	8/4/23	
CRTPA EMPLOYEE TIME SHEET  DAY DATE VACATION HOURS SICK HOURS OTHER LEAVE  Mon 7/17/23 Tues 7/18/23 Wed 7/19/23 Thurs 7/20/23 Fri 7/21/23 8  Mon 7/24/23 Tues 7/25/23 8 Wed 7/19/23 Times 7/25/23 8 Thurs 7/25/23 Thurs 7/26/23 Thurs 7/26/23 Thurs 7/26/23 Thurs 7/26/23 Thurs 7/27/23 Thurs 7/28/23 Th	MP#	14156	DATE RANGE:	7/17/23	7/28/23
CRTPA EMPLOYEE TIME SHEET  DAY DATE VACATION HOURS SICK HOURS OTHER LEAVE  Mon 7/17/23 Tues 7/18/23 Wed 7/19/23 Thurs 7/20/23 Fri 7/21/23 8  Mon 7/24/23 Tues 7/25/23 8 Wed 7/19/23 Times 7/25/23 8 Thurs 7/25/23 Thurs 7/26/23 Thurs 7/26/23 Thurs 7/26/23 Thurs 7/26/23 Thurs 7/27/23 Thurs 7/28/23 Th	EDT:	460101			
DAY DATE VACATION HOURS SICK HOURS OTHER LEAVE  Mon 7/17/23 Tues 7/18/23 Wed 7/19/23 Thurs 7/20/23 Fri 7/21/23 8  Mon 7/24/23 Tues 7/25/23 8 Wed 7/26/23 4 Thurs 7/27/23 Fri 7/28/23  Comments:  By signing below the employee indicates that the foregoing are the hours of leave taken during the payroll period and that aside from such leave time, the employee has worked during the payroll period in accordance with his/her job requirements.	LFI.	400101	CRTPA EMPLOYE	F TIME SHEET	
Mon 7/17/23 Tues 7/18/23 Wed 7/19/23 Thurs 7/20/23 Fri 7/21/23 8  Mon 7/24/23 Tues 7/25/23 8  Wed 7/26/23 4  Thurs 7/27/23 Fri 7/28/23  Comments:  By signing below the employee indicates that the foregoing are the hours of leave taken during the payroll period and that aside from such leave time, the employee has worked during the payroll period in accordance with his/her job requirements.					
Tues 7/18/23  Wed 7/19/23  Thurs 7/20/23  Fri 7/21/23 8  Mon 7/24/23  Tues 7/25/23 8  Wed 7/26/23 4  Thurs 7/27/23  Fri 7/28/23  Somments:  By signing below the employee indicates that the foregoing are the hours of leave taken during the payroll period and that aside from such leave time, the employee has worked during the payroll period in accordance with his/her job requirements.	DAY	DATE	VACATION HOURS	SICK HOURS	OTHER LEAVE
Tues 7/18/23  Wed 7/19/23  Thurs 7/20/23  Fri 7/21/23 8  Mon 7/24/23  Tues 7/25/23 8  Wed 7/26/23 4  Thurs 7/27/23  Fri 7/28/23  Somments:  By signing below the employee indicates that the foregoing are the hours of leave taken during the payroll period and that aside from such leave time, the employee has worked during the payroll period in accordance with his/her job requirements.					
Thurs 7/20/23  Fri 7/21/23 8  Mon 7/24/23  Tues 7/25/23 8  Wed 7/26/23 4  Thurs 7/27/23  Fri 7/28/23  Comments:  By signing below the employee indicates that the foregoing are the hours of leave taken during the payroll period and that aside from such leave time, the employee has worked during the payroll period in accordance with his/her job requirements.					
Thurs 7/20/23  Fri 7/21/23 8  Mon 7/24/23  Tues 7/25/23 8  Wed 7/26/23 4  Thurs 7/27/23  Fri 7/28/23  Comments:  By signing below the employee indicates that the foregoing are the hours of leave taken during the payroll period and that aside from such leave time, the employee has worked during the payroll period in accordance with his/her job requirements.					
Fri 7/21/23 8  Mon 7/24/23 Tues 7/25/23 8  Wed 7/26/23 4  Thurs 7/27/23  Fri 7/28/23  Comments:  By signing below the employee indicates that the foregoing are the hours of leave taken during the payroll period and that aside from such leave time, the employee has worked during the payroll period in accordance with his/her job requirements.					
Mon 7/24/23 Tues 7/25/23 8  Wed 7/26/23 4  Thurs 7/27/23  Fri 7/28/23  Comments:  By signing below the employee indicates that the foregoing are the hours of leave taken during the payroll period and that aside from such leave time, the employee has worked during the payroll period in accordance with his/her job requirements.					
Tues 7/25/23 8  Wed 7/26/23 4  Thurs 7/27/23  Fri 7/28/23  Comments:  By signing below the employee indicates that the foregoing are the hours of leave taken during the payroll period and that aside from such leave time, the employee has worked during the payroll period in accordance with his/her job requirements.	Fri	7/21/23	8		
Tues 7/25/23 8  Wed 7/26/23 4  Thurs 7/27/23  Fri 7/28/23  Comments:  By signing below the employee indicates that the foregoing are the hours of leave taken during the payroll period and that aside from such leave time, the employee has worked during the payroll period in accordance with his/her job requirements.	Man	7/04/00			
Wed 7/26/23 4  Thurs 7/27/23  Fri 7/28/23  Comments:  By signing below the employee indicates that the foregoing are the hours of leave taken during the payroll period and that aside from such leave time, the employee has worked during the payroll period in accordance with his/her job requirements.			0		
Thurs 7/27/23 Fri 7/28/23  Comments:  By signing below the employee indicates that the foregoing are the hours of leave taken during the payroll period and that aside from such leave time, the employee has worked during the payroll period in accordance with his/her job requirements.					
Fri 7/28/23  Comments:  By signing below the employee indicates that the foregoing are the hours of leave taken during the payroll period and that aside from such leave time, the employee has worked during the payroll period in accordance with his/her job requirements.			4		
Comments:  By signing below the employee indicates that the foregoing are the hours of leave taken during the payroll period and that aside from such leave time, the employee has worked during the payroll period in accordance with his/her job requirements.					
By signing below the employee indicates that the foregoing are the hours of leave taken during the payroll period and that aside from such leave time, the employee has worked during the payroll period in accordance with his/her job requirements.		1720/20			
payroll period and that aside from such leave time, the employee has worked during the payroll period in accordance with his/her job requirements.	Comments:				
July 27, 2023  EMPLOYEE SIGNATURE  DATE		Trecas	a con		
APPROVED BY DATE	PPROVED BY				DATE
PAYROLL CLERKS SIGNATURE DATE	AYROLL CLER	RKS SIGNATURE			DATE
For Payroll Clerks Use Only:	or Payroll Clo	rks Hsa Only			
Paid Holiday		iko ooc omy.			
Personal Leave	-	9			
Sick Leave					
Administrative Leave		Leave			
Catastrophic Leave					
Wellness Leave					
Floating Holiday	loating Holida	ıy			
Personal Day	ersonal Day				
TOTAL	OTAL				
This record is maintained for administrative purposes only and does not in any way impact the employees					
wages or exempt status.	his record is ma	aintained for admir	nistrative purposes only and does no	t in any way impact the er	mplovees

Employee Name Greg Slay
Employee Number 14156 Department

CRTPA VACATION, SICK, HOLIDAY OR OTHER TIME SHOULD BE LISTED UNDER THE ADMIN TASK

Payroll Date 08/18/23

Payroll Range 07/31/23 thru 08/11/23

		Task 1.0 Admin	Task 2.0 Data	Task 3.0 LRP	Task 4.0 SRP	Task 5.0 Mobility	Task 6.0 Public	Task 7.0 Special
Day	Date		Collection			Planning	Inv.	Projects
		701	989	703	990	706	705	995
			·			·		
Mon	07/31/23	3		4				1
Tues	08/01/23	1		4	2	1		
Wed	08/02/23	8						
Thurs	08/03/23	8						
Fri	08/04/23	8						
Mon	08/07/23	8						
Tues	08/08/23	8						
Wed	08/09/23	8						
Thurs	08/10/23	5				2		1
Fri	08/11/23	2		2		2		2

Hours	Activity
8	Admin, staff meeting, Apportionment Plan, Smoothed boundary
8	Admin, Apportionment Plan, Census data, Reconnecting Communities, US 90 Trail
8	Personal leave
8	Sick leave
8	Sick leave
8	Admin, sick leave, regional trails, Freight Study
8	Admin, Apportionment Plan, regioanl trails, Freight Study

EMP NAME:	Greg Slay	PAYROLL DATE:	8/18/23					
EMP#	14156	DATE RANGE:	7/31/23	8/11/23				
LIVIF #	14130	DATE RANGE.	7/31/23	0/11/23				
DEPT:	460101							
	CRTPA EMPLOYEE TIME SHEET							
DAY	DATE	VACATION HOURS	SICK HOURS	OTHER LEAVE				
Mon	7/31/23							
Tues	8/1/23							
Wed	8/2/23	8						
Thurs	8/3/23	8						
Fri	8/4/23	8						
Mon	8/7/23	8						
Tues	8/8/23	Ü	8					
Wed	8/9/23		8					
Thurs	8/10/23		3					
Fri	8/11/23							
Comments:								
	with his/her job red			August 11, 2023				
EMPLOYEE S	IGNATURE			DATE				
APPROVED B	Y			DATE				
DAVE OLI OLI				DATE				
PAYROLL CLI	ERKS SIGNATURE			DATE				
For Payroll C	lerks Use Only:							
Paid Holiday								
Personal Leave								
Sick Leave								
Administrative Leave								
Catastrophic Leave								
Wellness Leave								
Floating Holiday								
Personal Day	<i>'</i>							
TOTAL								
This record is r	maintained for admin	istrative purposes only and does no	at in any way impact the om	nolovees				
wages or exem		istrative purposes only and does no	or in any way impact the eff	ipioyees				
wages or exert	ipi siaius.							

Employee Name Greg Slay
Employee Number 14156 Department

CRTPA VACATION, SICK, HOLIDAY OR OTHER TIME SHOULD BE LISTED UNDER THE ADMIN TASK

09/01/23 Payroll Date

Payroll Range 08/14/23 thru 08/25/23

		Task 1.0	Task 2.0	Task 3.0	Task 4.0	Task 5.0	Task 6.0	Task 7.0
		Admin	Data	LRP	SRP	Mobility	Public	Special
Day	Date		Collection			Planning	Inv.	Projects
		701	989	703	990	706	705	995
Mon	08/14/23	4		3		1		
Tues	08/15/23	2	2	2	1		1	
Wed	08/16/23	2	2	2		1	1	
Thurs	08/17/23	2	2	2	1		1	
Fri	08/18/23			2		3	2	1
Mon	08/21/23	1		2	1	2		2
Tues	08/22/23	4	1			2		1
Wed	08/23/23	2	3	2		1		
Thurs	08/24/23	2	3			2		1
Fri	08/25/23		2	2	1	2		1
								· · · · · · · · · · · · · · · · · · ·

Hours	Activity
8 8	Admin, staff meeting, Land Use/Mobility Element, Apportionment Plan, regional trails  Admin, EC agenda, Apportionment Plan, TIP, website
8 8 8	FDOT Non-motorized count program, safety data, crash data, Census data, Admin, FDOT Quarterly, Censes data, website Apportionment Plan. SR 267. ITS. website. Freight Study
8	Briefing - Minor, Apportionment Plan, PPLs, ITS, SRTS Exec Committee, crash data, regional trails.
8	Exec Committee, crasn data, regional trails,  Admin, U-SDK, Census data,  Admin, school zone camera enforcement, U-SDK, ITS, Telecommuting Study
8	U-SDK, Apportionment Plan, ITS, Telecommuting Study

EMP NAME:	Greg Slay	PAYROLL DATE:	9/1/23	
EMP#	14156	DATE RANGE:	8/14/23	8/25/23
DEPT:	460101			
		CRTPA EMPLOYI	EE TIME SHEET	
DAY	DATE	VACATION HOURS	SICK HOURS	OTHER LEAVE
Mon	8/14/23			
Tues	8/15/23			
Wed	8/16/23			
Thurs	8/17/23			
Fri	8/18/23			
Mon	8/21/23			
Tues	8/22/23			
Wed	8/23/23			
Thurs	8/24/23			
Fri	8/25/23			
Comments:				
	with his/her job red		,	August 25, 2023
EMPLOYEE SI	GNATURE			DATE
APPROVED BY	(			DATE
PAYROLL CLE	RKS SIGNATURE			DATE
For Payroll Cland Holiday Personal Leav Sick Leave Administrative Catastrophic I Wellness Leav Floating Holid Personal Day	E Leave Leave ve ay			
TOTAL This record is m		strative purposes only and does no	t in any way impact the en	nployees

Employee Name Greg Slay

Employee Number 14156
Department CRTPA

CRTPA VACATION, SICK, HOLIDAY OR OTHER TIME SHOULD BE LISTED UNDER THE ADMIN TASK

Payroll Date 09/15/23

Payroll Range 08/28/23 thru 09/08/23

		Task 1.0	Task 2.0	Task 3.0	Task 4.0	Task 5.0	Task 6.0	Task 7.0
		Admin	Data	LRP	SRP	Mobility	Public	Special
Day	Date		Collection			Planning	Inv.	Projects
		701	989	703	990	706	705	995
Mon	08/28/23	4	2	1		1		
Tues	08/29/23	6		1		1		
Wed	08/30/23	8						
Thurs	08/31/23	8						
Fri	09/01/23	8						
Mon	09/04/23	8						
Tues	09/05/23	8						
Wed	09/06/23	8						
Thurs	09/07/23	8						
Fri	09/08/23	8						

Activity

8 Admin, staff meeting, crash data, Census data, ITS

8 Admin, personal leave, census data, ITS

8 Admin - Hurricane

8 Admin - Hurricane

8 Admin - Hurricane

8 Holiday

8 Committees, FAPA

8 FAPA

8 FAPA

8 FAPA

EMP NAME:         Greg Slay         PAYROLL DATE:         9/15/23           EMP # 14156         DATE RANGE:         8/28/23         9/8/23           DEPT:         460101           CRTPA EMPLOYEE TIME SHEET           DAY         DATE         VACATION HOURS         SICK HOURS         OTHER LEA           Mon         8/28/23         4           Tues         8/30/23         8           Thurs         8/1/23         8           Mon         9/4/23         6           Mon         9/4/23         8           Thurs         9/5/23         Thurs         9/5/23         Thurs         9/6/23         Thurs         9/8/23         Comments:           By signing below the employee indicates that the foregoing are the hours of leave taken during the payroll period and that aside from such leave time, the employee has worked during the payroll period in accordance with his/her job requirements.										
CRTPA EMPLOYEE TIME SHEET										
DAY   DATE   VACATION HOURS   SICK HOURS   OTHER LEA										
DAY         DATE         VACATION HOURS         SICK HOURS         OTHER LEA           Mon         8/28/23         4 <td></td>										
Mon 8/28/23 Tues 8/29/23 4  Wed 8/30/23 8  Thurs 8/31/23 8  Fri 9/1/23 6  Mon 9/4/23 8  Tues 9/5/23  Wed 9/6/23  Thurs 9/7/23  Fri 9/8/23  Comments:  By signing below the employee indicates that the foregoing are the hours of leave taken during the payroll period and that aside from such leave time, the employee has worked during the payroll period	CRTPA EMPLOYEE TIME SHEET									
Mon 8/28/23 Tues 8/29/23 4  Wed 8/30/23 8  Thurs 8/31/23 8  Fri 9/1/23 6  Mon 9/4/23 8  Tues 9/5/23  Wed 9/6/23  Thurs 9/7/23  Fri 9/8/23  Comments:  By signing below the employee indicates that the foregoing are the hours of leave taken during the payroll period and that aside from such leave time, the employee has worked during the payroll period	VE									
Tues 8/29/23 4  Wed 8/30/23 8  Thurs 8/31/23 8  Fri 9/1/23 6  Mon 9/4/23 8  Tues 9/5/23  Wed 9/6/23  Thurs 9/7/23  Fri 9/8/23  Comments:  By signing below the employee indicates that the foregoing are the hours of leave taken during the payroll period and that aside from such leave time, the employee has worked during the payroll period										
Tues 8/29/23 4  Wed 8/30/23 8  Thurs 8/31/23 8  Fri 9/1/23 6  Mon 9/4/23 8  Tues 9/5/23  Wed 9/6/23  Thurs 9/7/23  Fri 9/8/23  Comments:  By signing below the employee indicates that the foregoing are the hours of leave taken during the payroll period and that aside from such leave time, the employee has worked during the payroll period										
Wed 8/30/23 8  Thurs 8/31/23 8  Fri 9/1/23 6  Mon 9/4/23 8  Tues 9/5/23 8  Wed 9/6/23  Thurs 9/7/23  Fri 9/8/23  Comments:  By signing below the employee indicates that the foregoing are the hours of leave taken during the payroll period and that aside from such leave time, the employee has worked during the payroll period										
Thurs 8/31/23 6  Fri 9/1/23 6  Mon 9/4/23 8  Tues 9/5/23  Wed 9/6/23  Thurs 9/7/23  Fri 9/8/23  Comments:  By signing below the employee indicates that the foregoing are the hours of leave taken during the payroll period and that aside from such leave time, the employee has worked during the payroll period										
Fri 9/1/23 6  Mon 9/4/23 8  Tues 9/5/23  Wed 9/6/23  Thurs 9/7/23  Fri 9/8/23  Comments:  By signing below the employee indicates that the foregoing are the hours of leave taken during the payroll period and that aside from such leave time, the employee has worked during the payroll period										
Mon 9/4/23 8  Tues 9/5/23  Wed 9/6/23  Thurs 9/7/23  Fri 9/8/23  Comments:  By signing below the employee indicates that the foregoing are the hours of leave taken during the payroll period and that aside from such leave time, the employee has worked during the payroll period										
Tues 9/5/23  Wed 9/6/23  Thurs 9/7/23  Fri 9/8/23  Comments:  By signing below the employee indicates that the foregoing are the hours of leave taken during the payroll period and that aside from such leave time, the employee has worked during the payroll period										
Tues 9/5/23  Wed 9/6/23  Thurs 9/7/23  Fri 9/8/23  Comments:  By signing below the employee indicates that the foregoing are the hours of leave taken during the payroll period and that aside from such leave time, the employee has worked during the payroll period										
Wed 9/6/23 Thurs 9/7/23 Fri 9/8/23  Comments:  By signing below the employee indicates that the foregoing are the hours of leave taken during the payroll period and that aside from such leave time, the employee has worked during the payroll period										
Thurs 9/7/23 Fri 9/8/23  Comments:  By signing below the employee indicates that the foregoing are the hours of leave taken during the payroll period and that aside from such leave time, the employee has worked during the payroll period										
Fri 9/8/23  Comments:  By signing below the employee indicates that the foregoing are the hours of leave taken during the payroll period and that aside from such leave time, the employee has worked during the payroll period										
Comments:  By signing below the employee indicates that the foregoing are the hours of leave taken during the payroll period and that aside from such leave time, the employee has worked during the payroll period										
By signing below the employee indicates that the foregoing are the hours of leave taken during the payroll period and that aside from such leave time, the employee has worked during the payroll period										
payroll period and that aside from such leave time, the employee has worked during the payroll period										
September 8, 2023										
EMPLOYEE SIGNATURE DATE										
APPROVED BY DATE										
PAYROLL CLERKS SIGNATURE DATE										
For Payroll Clerks Use Only: Paid Holiday Personal Leave Sick Leave Administrative Leave Catastrophic Leave Wellness Leave Floating Holiday Personal Day										
TOTAL  This record is maintained for administrative purposes only and does not in any way impact the employees wages or exempt status.										

Employee Name Greg Slay
Employee Number 14156 Department

CRTPA VACATION, SICK, HOLIDAY OR OTHER TIME SHOULD BE LISTED UNDER THE ADMIN TASK

Payroll Date 09/29/23

Payroll Range 09/11/23 thru 09/22/23

		Task 1.0	Task 2.0	Task 3.0	Task 4.0	Task 5.0	Task 6.0	Task 7.0
		Admin	Data	LRP	SRP	Mobility	Public	Special
Day	Date		Collection			Planning	Inv.	Projects
		701	989	703	990	706	705	995
Mon	09/11/23	2	1	2	1	2		
Tues	09/12/23			4	2	2		
Wed	09/13/23	2		2		2		2
Thurs	09/14/23	2	1	2		2	1	
Fri	09/15/23	2	2	1		1		2
Mon	09/18/23	8						
Tues	09/19/23	8						
Wed	09/20/23	8						
Thurs	09/21/23	8						
Fri	09/22/23	2	2	2		2		
			•		•			

Hours	Activity
8	Admin, staff meeting,crash data, Census data, ITS
8 8	Census data, Apportionment Plan, RMP, SR 267, regional trails
8	Admin, bylaws, Apportionment Plan, SRTS, Telecommuting Study SIS designation, regional trails, website
8	Admin, U-SDK, Census data, regional trails, Freith Study
8	Admin - Jury Duty
8	Admin, U-SDK, RMP, regional trails,

EMP NAME:	Greg Slay	PAYROLL DATE:	9/29/23	
EMP#	14156	DATE RANGE:	9/11/23	9/22/23
DEPT:	460101			
		CRTPA EMPLOY	EE TIME SHEET	
DAY	DATE	VACATION HOURS	SICK HOURS	OTHER LEAVE
Mon	9/11/23			
Tues	9/12/23			
Wed	9/13/23			
Thurs	9/14/23			
Fri	9/15/23			
Mon	9/18/23			
Tues	9/19/23			
Wed	9/20/23			
Thurs	9/21/23			
Fri	9/22/23			
Comments:				
	with his/her job red		and the same of th	-y, o., <b>p</b>
EMPLOYEE SIG	GNATURE			DATE
APPROVED BY	(			DATE
PAYROLL CLE	RKS SIGNATURE			DATE
For Payroll Cle Paid Holiday Personal Leav Sick Leave Administrative Catastrophic L Wellness Leav Floating Holida Personal Day	Leave Leave ve			
TOTAL This record is m wages or exemp		strative purposes only and does no	t in any way impact the en	nployees

#### **CRTPA TASK SHEET**

Employee Name Greg Slay
Employee Number 14156 Department

CRTPA VACATION, SICK, HOLIDAY OR OTHER TIME SHOULD BE LISTED UNDER THE ADMIN TASK

Payroll Date 10/13/23

Payroll Range 09/25/23 thru 10/06/23

		Task 1.0	Task 2.0	Task 3.0	Task 4.0	Task 5.0	Task 6.0	Task 7.0
		Admin	Data	LRP	SRP	Mobility	Public	Special
Day	Date		Collection			Planning	Inv.	Projects
		701	989	703	990	706	705	995
Mon	09/25/23	5		1	1	1		
Tues	09/26/23	2	1	1		2		2
Wed	09/27/23	2		2	1	1		2
Thurs	09/28/23	3		1	1			3
Fri	09/29/23		2	1	2	2		1
Mon	10/02/23	3		1	1	3		
Tues	10/03/23	2		2		2	1	1
Wed	10/04/23		2	2		3		1
Thurs	10/05/23	2	6					
Fri	10/06/23	8						

Hours	Activity
8 8 8 8	Admin, staff meeting, Ceneus data, PPLs, regional trails Finance, Airport FTZ, ITS, School Safety Study Admin, RMP, Stametro, Telecommuting Study, Freight Study Admin, RMP, Telecommuting Study Crash data, RMP, PPLs/TIP, TDP, Telecommuting Study
8 8 8	Admin, staff meeting, RMP, regional trails  Admin, Procurement, CCSW, RMP, regional trails, website Crash data, RMP, ITS, regional trails, School Safety Study  Admin, DEP First Bike helmet fittina
8	Personal leave

EMP NAME:	Greg Slay	PAYROLL DATE:	10/13/23		
EMP#	14156	DATE RANGE:	9/25/23	10/6/23	
DEPT:	460101				
		CRTPA EMPLOYI	EE TIME SHEET		
DAY	DATE	VACATION HOURS	OTHER LEAVE		
Mon	9/25/23				
Tues	9/26/23				
Wed	9/27/23				
Thurs	9/28/23				
Fri	9/29/23				
Man	40/0/00				
Mon Tues	10/2/23 10/3/23				
Wed	10/3/23				
Thurs	10/5/23				
Fri	10/6/23	8			
	10/0/20	Ŭ			
Comments:					
in accordance v	with his/her job red		ias worked during the pa	October 6, 2023	
EMPLOYEE SIG	SNATURE			DATE	
APPROVED BY				DATE	
PAYROLL CLE	RKS SIGNATURE			DATE	
For Payroll Cle Paid Holiday Personal Leave Sick Leave Administrative Catastrophic L Wellness Leav Floating Holida Personal Day	Leave eave				
TOTAL  This record is manages or exemp		strative purposes only and does no	t in any way impact the em	ployees	

November 21, 2023



# CRTPA FISCAL YEAR (FY) 2023 – FY 2024 UNIFIED PLANNING WORK PROGRAM AMENDMENT

Type of ITEM: Consent

#### **S**TATEMENT OF ISSUE

The purpose of this item is to amend the CRTPA FY 2023 – FY 2024 Unified Planning Work Program (UPWP) to add Subtask 5.7.1, Public Engagement for the Tallahassee to Havana Feasibility Study (Attachment 1), and to add Subtask 7.5.1, a Safe Streets for All (SS4A) North Monroe Street Implementation Plan (Attachment 2).

#### **HISTORY AND ANALYSIS**

The UPWP is a federally required document that describes the work activities, schedule and budget planned for the CRTPA operations, staffing, and consultant projects. The UPWP is produced the biannually and is amended as necessary to reflect changes in funding and/or work tasks.

Subtask 5.7.1 is added and provides the public engagement component for the Tallahassee to Havana Multi-Use Trail Feasibility Study. Public engagement is an essential component of the transportation planning process. The UPWP Subtask 7.5.1 details the work schedule, engagement activities and deliverables. Funding for the work, \$11,500, is reallocated from Subtask 7.3, Other Mobility Studies TBD.

Subtask 7.5 provides funding for further evaluation and analysis of roadway segments on the High Injury Network (HIN) as identified in the CRTPA's Safe Streets for All (SS4A) Safety Action Plan. Subtask 7.5.1 introduces SS4A Safety Implementation Plan for North Monroe Street. Segments of this roadway are identified on the HIN. The proposed activities, deliverables and schedule are detailed and the \$208,250 of SU funds programmed in 7.5 will be used for the Implementation Plan.

The funding for these projects is being reallocated from Subtask 7.3, "Other Projects To Be Determined."

#### **RECOMMENDED ACTION**

Option 1: Approve the amendment to the FY 2023 – FY 2024 Unified Planning Work Program (UPWP) to add Subtask 5.7.1, Public Engagement for the Tallahassee to Havana Feasibility Study, and associated budget; and the addition of Subtask 7.5.1, a Safe Streets for All (SS4A) North Monroe Street Implementation Plan.

Option 2: Provide other direction.

#### **ATTACHMENTS**:

Attachment 1: Subtask 5.7.1, Public Engagement for the Tallahassee to Havana Feasibility Study Attachment 2: Subtask 7.5.1 SS4A North Monroe Street Implementation Plan

#### 5.7.1 Public Involvement Tallahassee to Havana Multi-Use Trail BUDGET: \$15,0000

Responsible Agency: CRTPA (Consultant support will be used to complete this task.)

Purpose: Complete supplemental public engagement activity in support of Tallahassee to Havana Multi-Use Trail.

Required Activity	End Products	Completion Date
Coordination meetings with staff. Prepare meeting materials.	Power Point Presentation, Information Boards (location map, environmental, typical section, property owners), Project handouts, and web site support information.	Project Begins November 2023
Identify property owners and homeowners in subdivisions adjacent to the project corridor.	List of property owners adjacent to the corridor and homeowners in adjacent subdivisions.	December 2023
Meeting(s) Notice	Postcards mailed to identified property owners, meeting(s) notice advertised on CRTPA website and social media. Gadsden County Public Information Officer notice to the Gadsden County community.	December 2023
Meeting(s)	Conduct Public Meeting(s)	January 2024
Meeting(s) and Reporting	Summary report of public involvement activities and comments. Draft and final project report with updated project limits and results from public involvement.	January 2024
Presentation to CRTPA Committees and Board	Meeting Material and Presentation	February 2024

**Subtask 7.5.1:** Safe Streets for All North Monroe Street Safety Implementation Plan (Proposed Budget \$208,250)

Responsible Agency: CRTPA (Consultant support will be used to complete this task.)

**Purpose:** Complete supplemental planning activities in support of SS4A Action Plan through additional data collection and analysis of corridor and intersections identified on the High Injury Network. The North Monroe Street study will drill down to understand the existing conditions and the contributing factors to serious injuries and fatalities, evaluate crash cluster locations, and identify challenges and opportunities for improvement, including recommendations for construction, operational and educational responses. The final product is an implementation plan.

Required Activity	End Products	Completion Date
Engage SS4A Leon County Task Force and stakeholders. Compile additional/supplemental data (crash and speed data, field review, environmental justice, community surveys and site geometry as necessary). Data to include outreach and information gathered by the N. Monroe Street Task Force and accompanying charettes.	SS4A Task Force and stakeholders list. Meeting schedules, materials, and summaries. Site data collected. Collect information on site conditions and public involvement from prior planning activities and charettes.	Nov - Dec 2023
Analyze and summarize data collected, site conditions and public involvement material.	Analysis of data collected and available supplemental material.	Dec 2023 - May 2024
Evaluate information collected from public surveys and determine additional public involvement activities. Conduct outreach as identified if necessary.	Documentation and summary of public involvement and stakeholder meetings as applicable.	Feb - May 2024
Draft and Final Report to include short, medium, and long-term recommendations for project implementation.	Draft and Final Report .	May - June 2024

November 21, 2023



# FISCAL YEAR (FY) 2024 – FY 2028 TRANSPORTATION IMPROVEMENT PROGRAM AMENDMENT

Type of Item: Roll Call

#### **STATEMENT OF ISSUE**

The purpose of this item is to adopt Resolution No. 2023-11-6A *(Attachment 1)* amending the CRTPA FY 2024 - FY 2028 TIP to reflect the addition of the following multi-modal transit project and funding:

<u>Tallahassee Connection: Sustainable Southside Transit Center FPID No. 442542-3:</u>
 (Leon County) Fifteen Million in federal grant [TIGR] funding is added in FY 24 for the construction of the City of Tallahassee's project, the Sustainable Southside Transit Center. (Attachment 2)

#### **CRTPA COMMITTEE MEETINGS**

At the November 7, 2023 meetings, the Technical Advisory Committee and the Citizens Multi-Modal Advisory Committee recommended the Board adopt Resolution No. 2023-11-6A.

#### **HISTORY AND ANALYSIS**

Adopted annually, the CRTPA's Transportation Improvement Program reflects those projects in the region that have received state and federal funding in the Florida Department of Transportation (FDOT) Five-year Work Program. Subsequent to adoption, the TIP is occasionally amended to reflect project changes, such as the addition or deletion of a project. The FDOT District Three requested Project No. 442542-3, and the associated federal funding, be amended into the CRTPA's TIP for the purpose of tracking the project.

Awarded through the Rebuilding American Infrastructure with Sustainability and Equity competitive grant process, the 15 million in [TGR] funding will support the construction of the Southside Transit Center. Once complete the project enhances access to public transportation and furthers the City of Tallahassee's goal to provide a safe, sustainable, and reliable transportation system for all. In addition, while not reflected in the funding line, one million dollars in state monies is programmed as part of the required funding match. This is noted on the project page.

Subsequent to Board approval, the executed Resolution and TIP project page will be forwarded to the Department of Transportation and the FY 2024— FY 2028 TIP will be updated to reflect the addition of the project.

#### **RECOMMENDED ACTION**

- Option 1: Adopt Resolution No. 2023-11-6A amending the FY 2024 FY 2028 Transportation Improvement Program to reflect the addition of a multi-modal transit project and funding as follows:
  - Tallahassee Connection: Sustainable Southside Transit Center FPID No. 442542-3: (Leon County) Fifteen Million in [TIGR] federal grant funding is added in FY 24 for the construction of the City of Tallahassee's project, the Sustainable Southside Transit Center.

Option 2: Provide other direction.

#### **ATTACHMENTS**

Attachment 1: Resolution No. 2023-11-6A

Attachment 2: CRTPA FY 2024 - FY 2028 TIP Page FPID No. 442542-3

#### **CRTPA RESOLUTION 2023-11-6A**

### A RESOLUTION OF THE CAPITAL REGION TRANSPORTATION PLANNING AGENCY (CRTPA) BOARD ENDORSING THE AMENDMENT TO THE FY 2024 – 2028 TRANSPORTATION IMPROVEMENT PROGRAM

Whereas, the Capital Region Transportation Planning Agency (CRTPA) is the organization designated by the Governor of Florida on August 17, 2004 together with the State of Florida, for carrying out provisions of 23 U.S.C. 134 (h) and (i)(2), (3) and (4); CFR 450.324, 326, 328, 330, and 332; and FS 339.175 (5) and (7); and

Whereas, the Transportation Improvement Program (TIP) shall be endorsed annually by the CRTPA and submitted to the Governor of the State of Florida, to the Federal Transit Administration, and to the Federal Highway Administration, through the State of Florida;

Whereas, the TIP is periodically amended to maintain consistency with the Florida Department of Transportation Work Program and;

Whereas, authorization for federal funding of projects within an urbanized area cannot be obtained unless the projects are included in the CRTPA's TIP.

#### NOW, THEREFORE LET IT BE RESOLVED BY THE CAPITAL REGION TRANSPORTATION PLANNING AGENCY (CRTPA) THAT:

The CRTPA amends the FY 2024 – FY 2028 Transportation Improvement Programs to reflect:

• <u>Tallahassee Connection: Sustainable Southside Transit Center FPID No. 442542-3: (Leon County)</u> Fifteen million in federal grant [TIGR] funding in FY 24 for the construction of the City of Tallahassee's project, the Sustainable Southside Transit Center.

**Capital Region Transportation Planning Agency** 

Passed and duly adopted by the Capital Region Transportation Planning Agency Board on this 21st day of November 2023.

	Ву:
	Rick Minor, Chair
Attest:	
Greg Slay, Executive Director	

### **StarMetro Sustainable Southside Transit Center Non-SIS**



Project Description: BUS TRANSFER STATION
Lead Agency: MANAGED BY STARMETRO -

CITY OF TALLAHASSEE

County: LEON Length: 00

LOCATION:	ORANGE AVE AND
-----------	----------------

MERIDIAN RD

Phase	Fund Code	PRIOR YEAR	2024	2025	2026	2027	2028	Total
CST	TIGR	0	15,000,000	0	0	0	0	400,000
			15,000,000					400,000

The Florida Department of Transportation has programmed \$1 million dollars of state funds as a match for this project.

Prior Year Cost: 0
Future Year Cost: 0

Total Project Cost: 15,000,000

LRTP: 2045 RMP Page 5-11 - Table 5-10

November 21, 2023



## FISCAL YEAR (FY) 2025 – FY 2029 DRAFT TENTATIVE WORK PROGRAM

Type of Item: Action

#### **STATEMENT OF ISSUE**

The FY 2025 – FY 2029 Tentative Work Program has been developed and will be presented by the Florida Department of Transportation (FDOT) District 3 staff. The Tentative Work Program identifies transportation projects in the Capital Region that have received state and federal funding in the next five (5) years. *Attachment 1* provides a summary table of programming by project/modal category. A copy of the Tentative Work Program for each County is provided in *Attachment 2* (Gadsden County), *Attachment 3* (Jefferson County), *Attachment 4* (Leon County) and *Attachment 5* (Wakulla County).

#### **COMMITTEE ACTION**

At the November 7, 2023 meetings, the Technical Advisory Committee and the Citizens Multi-Modal Advisory Committee received the Work Program for each of the four-counties as an informational item.

#### **HISTORY AND ANALYSIS**

Development of the Work Program occurs in coordination with the CRTPA. Annually the CRTPA adopts Project Priority Lists (PPLs) to provide FDOT guidance on the agency's funding priorities. The CRTPA's FY 2025 – FY 2029 PPLs, used in development of the Tentative Work Program, were adopted at the June 21, 2022 CRTPA meeting, with subsequent amendment. The PPLs are developed from the CRTPA's adopted plans and programs, including agency's long-range transportation plan ("Connections 2045 Regional Mobility Plan").

Highlights of the FY 2025 – FY 2029 Draft Tentative Work Program include the construction funding for the last segment of the Capital Circle widening project from Springhill Road to Crawfordville Road. Also, the two Leon County segments of the Crawfordville Road widening project have money programmed for right-of-way acquisition.

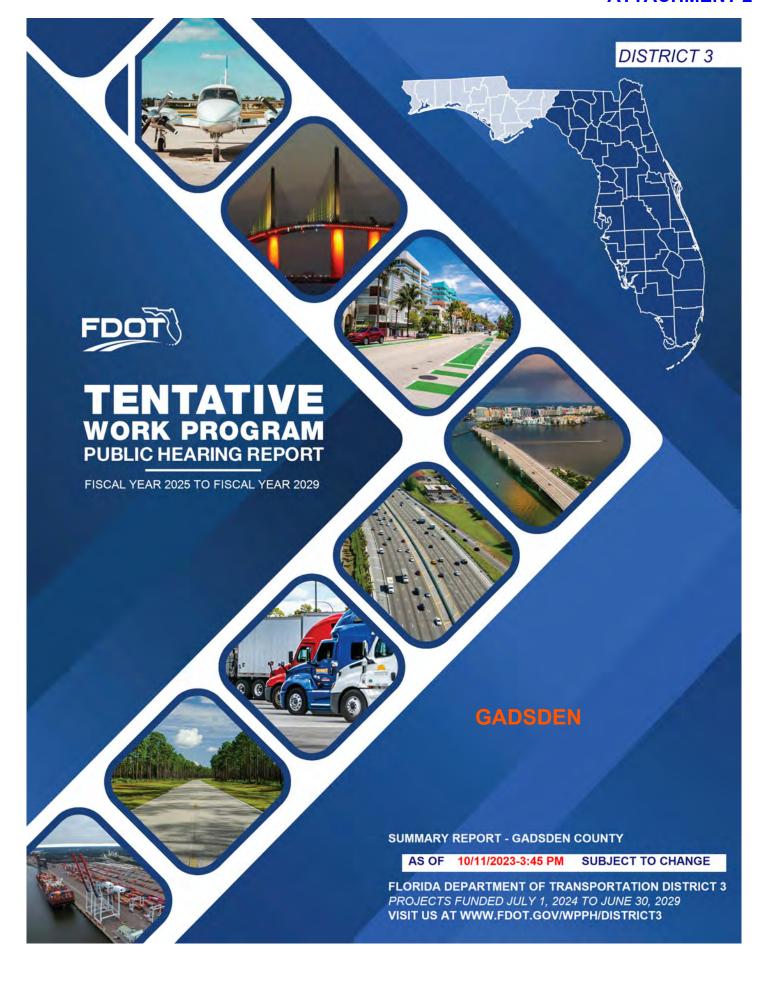
The CRTPA's No. 1 Regional Trail Priority, the Leon County segment of the US 90 Multi-use Trail, has funding for the Design Phase of the project. Additionally, the second Bike-ped Priority Project, the North Monroe sidewalk from Lakeshore to John Knox, is funded for construction. There is a significant investment in maintaining roadway and bridge conditions as well, which also supports the performance goals established by the Florida department of Transportation.

#### **A**TTACHMENTS

Attachment 1: Summary Table FDOT FY 2025 – FY 2029 Tentative Work Program Attachment 2: Gadsden County – Tentative FY 2025 – FY 2029 Work Program Attachment 3: Jefferson County – Tentative FY 2025 – FY 2029 Work Program Attachment 4: Leon County – Tentative FY 2025 – FY 2029 Work Program Attachment 5: Wakulla County – Tentative FY 2025 – FY 2029 Work Program

NEW CONSTRUCTION  R 369 (US 319) FROM L. L. WALLACE ROAD TO S SR 61 INTERSECTION Future Capacity  R 369 (US 319) FROM S OF WAKULLA CO LINE TO S OF L.L. WALLACE ROAD Future Capacity  IORTHEAST GATEWAY - WELAUNEE BLVD PH I (\$47M from BPIA for a total CST cost of 49.5 million)  R 263 CAPITAL CIR FROM SR 61 CRAWFORDVILLE TO CR 2203 SPRINGHILL RD  RESURFACING  R 267 FROM LIBERTY COUNTY LINE TO S OF SR 8 (I-10)  R 10 (US 90) FROM W OF 4 LANE TO DUVAL STREET  R 10 (US 90) FROM JACKSON COUNTY LINE TO BATES ST  R 12 FAIRBANKS RD FROM CR 157 CONCORD RD TO LEON CO LINE - PHASE II  R 63 (US 27) FROM SR 159 TO CR 270 SHADY REST RD  R 10 (US 90) FROM DUVAL ST TO W OF QUINCY CREEK  R 161A DOGTOWN RD FROM CR 161 POINT MILLIGAN RD TO CR 159 SALEM RD Includes adding shoulders.  R 274 PROVIDENCE RD FROM CR 65A JUNIPER CREEK RD TO SR 65 HOSFORD HWY  R 8 (I-10) FROM WEST OF SR 267 TO WEST OF SR 10 (US 90)  R 30 (US 98) FROM WAKULLA COUNTY LINE TO TAYLOR COUNTY LINE  R 158A (OLD LLOYD ROAD) FROM E OF LLOYD CREEK ROAD TO I-10 OVERPASS  R 20 (US 27) FROM WEST OF CR 259 TO WEST OF SR 57 (US 19)  R 59 GAMBLE RD FROM SR 30 (US98) TO CR 259 TRAM RD  R 149 BOSTON HIGHWAY FROM STILL ROAD TO GILEY ROAD - PHASE II Includes adding shoulders.  R 61 (US 319) FROM MIBBERWOLF CROSSING TO GEORGIA STATE LINE  R 61 (US 319) FROM TIMBERWOLF CROSSING TO GEORGIA STATE LINE  R 61 (US 319) FROM TIMBERWOLF CROSSING TO GEORGIA STATE LINE  R 61 (US 319) C.C. FROM CENTERVILLE RD TO SR 61 THOMASVILLE RD  R 66 PENSACOLA ST FROM RAILROAD OVERPASS TO SR 366 STADIUM DR  R 66 THOMASVILLE RD FR N OF SR 63 (US 27) MONROE ST TO N OF 9TH AVE (Additional \$4M in BPIA funding)	ROW ROW CST/CEI CST/CEI  CST RRU/CST RRU/CST CST CST CST CST CST CST CST PE/CST CST PE/CST PE/CST PE/CST CST CST CST CST CST CST CST CST CST	Leon Leon Leon Leon Leon Leon  Gadsden Gadsden Gadsden Gadsden Gadsden Gadsden Gadsden Gadsden Gadsden Gafsden Gafsden Gafsden Jefferson Jefferson Jefferson Jefferson Leon Leon	\$ 500,00 \$ 5,426,80 \$ 2,500,00 \$ 101,396,26 \$ 109,823,06 \$ 13,088,55 \$ 3,673,23 \$ 1,867,49 \$ 9,602,51 \$ 3,104,61 \$ 1,692,78 \$ 2,732,52 \$ 37,838,52 \$ 6,689,89 \$ 685,26 \$ 15,598,91 \$ 1,919,86 \$ 14,147,25
R 369 (US 319) FROM S OF WAKULLA CO LINE TO S OF L.L. WALLACE ROAD Future Capacity  JORTHEAST GATEWAY - WELAUNEE BLVD PH I (\$47M from BPIA for a total CST cost of 49.5 million)  R 263 CAPITAL CIR FROM SR 61 CRAWFORDVILLE TO CR 2203 SPRINGHILL RD  RESURFACING  R 267 FROM LIBERTY COUNTY LINE TO S OF SR 8 (I-10)  R 10 (US 90) FROM W OF 4 LANE TO DUVAL STREET  R 10 (US 90) FROM JACKSON COUNTY LINE TO BATES ST  R 12 FAIRBANKS RD FROM CR 157 CONCORD RD TO LEON CO LINE - PHASE II  R 63 (US 27) FROM SR 159 TO CR 270 SHADY REST RD  R 10 (US 90) FROM DUVAL ST TO W OF QUINCY CREEK  R 161 LD OGCTOWN RD FROM CR 161 POINT MILLIGAN RD TO CR 159 SALEM RD Includes adding shoulders.  R 274 PROVIDENCE RD FROM CR 65A JUNIPER CREEK RD TO SR 65 HOSFORD HWY  R 8 (I-10) FROM WEST OF SR 267 TO WEST OF SR 10 (US 90)  R 30 (US 98) FROM WAKULLA COUNTY LINE TO TAYLOR COUNTY LINE  R 158A (OLD LLOYD ROAD) FROM E OF LLOYD CREEK ROAD TO I-10 OVERPASS  R 20 (US 27) FROM WEST OF CR 259 TO WEST OF SR 57 (US 19)  R 59 GAMBLE RD FROM SR 30 (US98) TO CR 259 TRAM RD  R 149 BOSTON HIGHWAY FROM STILL ROAD TO GILEY ROAD - PHASE II Includes adding shoulders.  R 61 (THOMASVILLE HWY) FROM NORTH OF 9TH AVE TO NORTH LIVE OAK DRIVE  R 63 (US 27/MONROE ST) FROM SR 263 (CAPITAL CIRCLE) TO JOHN KNOX ROAD  R 61 (US 319) FROM TIMBERWOLF CROSSING TO GEORGIA STATE LINE  R 61 (US 319) C.C. FROM CENTERVILLE RD TO SR 61 SB TO ARDEN RD  R 66 (US 319) CRAWFORDVILLE RD FR S OF SR 61 SB TO ARDEN RD  R 66 (US 319) CRAWFORDVILLE RD FR S OF SR 61 SB TO ARDEN RD  R 66 PENSACOLA ST FROM RAILROAD OVERPASS TO SN 366 STADIUM DR  R 61 THOMASVILLE RD FR N OF SR 63 (US 27) MONROE ST TO N OF 9TH AVE (Additional \$4M in BPIA funding)	CST/CEI  CST/CEI  CST/CEI  CST/CEI  CST/CEI  CST/CEI  RRU/CST  CST  CST  CST  CST  CST  CST  PE/CST  CST  PE/CST  PE/CST  PE/CST  CST  PE/CST  CST  CST  CST  CST  CST  CST  CST	Leon Leon Leon Leon  Gadsden Jefferson Jefferson Jefferson Leon Leon	\$ 5,426,80 \$ 2,500,00 \$ 101,396,26 \$ 109,823,06 \$ 13,088,55 \$ 3,673,23 \$ 1,867,49 \$ 9,602,51 \$ 3,104,61 \$ 1,692,78 \$ 2,732,52 \$ 37,838,52 \$ 6,689,89 \$ 6,625,21 \$ 15,598,91 \$ 1,919,86
RESURFACING  RESURFACING  RESURFACING  RE 267 FROM LIBERTY COUNTY LINE TO S OF SR 8 (I-10)  RI 10 (US 90) FROM W OF 4 LANE TO DUVAL STREET  RI 10 (US 90) FROM W OF 4 LANE TO DUVAL STREET  RI 10 (US 90) FROM SR 159 TO CR 270 SHADY REST RD  RI 0 (US 90) FROM DUVAL ST TO W OF QUINCY CREEK  RI 10 (US 90) FROM DUVAL ST TO W OF QUINCY CREEK  RI 16 (US 90) FROM DUVAL ST TO W OF QUINCY CREEK  RI 16 (US 90) FROM DUVAL ST TO W OF QUINCY CREEK  RI 16 (US 90) FROM DUVAL ST TO W OF QUINCY CREEK  RI 16 (US 90) FROM DUVAL ST TO W OF QUINCY CREEK  RI 16 (US 90) FROM CR 161 POINT MILLIGAN RD TO CR 159 SALEM RD Includes adding shoulders.  RI 274 PROVIDENCE RD FROM CR 65A JUNIPER CREEK RD TO SR 65 HOSFORD HWY  RI 8 (I-10) FROM WEST OF SR 267 TO WEST OF SR 10 (US 90)  RI 30 (US 98) FROM WAKULLA COUNTY LINE TO TAYLOR COUNTY LINE  RI 158A (OLD LLOYD ROAD) FROM E OF LLOYD CREEK ROAD TO I-10 OVERPASS  RI 20 (US 27) FROM WEST OF CR 259 TO WEST OF SR 57 (US 19)  RI 59 GAMBLE RD FROM SR 30 (US98) TO CR 259 TRAM RD  RI 149 BOSTON HIGHWAY FROM STILL ROAD TO GILEY ROAD - PHASE II Includes adding shoulders.  RI 61 (US 319) FROM TIMBERWOLF CROSSING TO GEORGIA STATE LINE  RI 61 (US 319) FROM TIMBERWOLF CROSSING TO GEORGIA STATE LINE  RI 61 (US 319) C.C. FROM CENTERVILLE RD TO SR 61 SB TO ARDEN RD  RI 61 (US 319) C.C. FROM CENTERVILLE RD TO SR 61 SB TO ARDEN RD  RI 66 PENSACOLA ST FROM RAILROAD OVERPASS TO SR 366 STADIUM DR  RI 61 THOMASVILLE RD FR N OF SR 63 (US 27) MONROE ST TO N OF 9TH AVE (Additional \$4M in BPIA funding)	CST/CEI CST/CEI CST/CEI  CST/CEI  RRU/CST RRU/CST CST CST CST CST CST PE/CST CST PE/CST PE/CST PE/CST CST PE/CST CST CST CST CST CST CST CST CST CST	Gadsden Jefferson Jefferson Jefferson Jefferson Leon	\$ 2,500,00 \$ 101,396,26 \$ 109,823,06 \$ 13,088,55 \$ 13,088,55 \$ 3,673,23 \$ 1,867,49 \$ 9,602,51 \$ 3,104,61 \$ 1,692,78 \$ 2,732,52 \$ 37,838,52 \$ 6,689,89 \$ 685,26 \$ 6,625,21 \$ 15,598,91 \$ 1,919,86
R 263 CAPITAL CIR FROM SR 61 CRAWFORDVILLE TO CR 2203 SPRINGHILL RD  RESURFACING  R 267 FROM LIBERTY COUNTY LINE TO S OF SR 8 (I-10)  R 10 (US 90) FROM W OF 4 LANE TO DUVAL STREET  R 10 (US 90) FROM W OF 4 LANE TO DUVAL STREET  R 10 (US 90) FROM JACKSON COUNTY LINE TO BATES ST  R 12 FAIRBANKS RD FROM CR 157 CONCORD RD TO LEON CO LINE - PHASE II  R 63 (US 27) FROM SR 159 TO CR 270 SHADY REST RD  R 10 (US 90) FROM DUVAL ST TO W OF QUINCY CREEK  R 161A DOGTOWN RD FROM CR 161 POINT MILLIGAN RD TO CR 159 SALEM RD Includes adding shoulders.  R 274 PROVIDENCE RD FROM CR 65A JUNIPER CREEK RD TO SR 65 HOSFORD HWY  R 8 (I-10) FROM WEST OF SR 267 TO WEST OF SR 10 (US 90)  R 30 (US 98) FROM WAKULLA COUNTY LINE TO TAYLOR COUNTY LINE  R 158A (OLD LLOYD ROAD) FROM E OF LLOYD CREEK ROAD TO I-10 OVERPASS  R 20 (US 27) FROM WEST OF CR 259 TO WEST OF SR 57 (US 19)  R 59 GAMBLE RD FROM SR 30 (US98) TO CR 259 TRAM RD  R 149 BOSTON HIGHWAY FROM STILL ROAD TO GILEY ROAD - PHASE II Includes adding shoulders.  R 61 (THOMASVILLE HWY) FROM NORTH OF 9TH AVE TO NORTH LIVE OAK DRIVE  R 63 (US 27/MONROE ST) FROM SR 263 (CAPITAL CIRCLE) TO JOHN KNOX ROAD  R 61 (US 319) FROM TIMBERWOLF CROSSING TO GEORGIA STATE LINE  R 61 (US 319) C.C. FROM CENTERVILLE RD TO SR 61 THOMASVILLE RD  R 64 (US 319) CRAWFORDVILLE RD FR S OF SR 61 SB TO ARDEN RD  R 66 PENSACOLA ST FROM RAILROAD OVERPASS TO SR 366 STADIUM DR  R 66 THOMASVILLE RD FR N OF SR 63 (US 27) MONROE ST TO N OF 9TH AVE (Additional \$4M in BPIA funding)	CST/CEI  CST RRU/CST RRU/CST CST CST CST CST CST PE/CST CST PE/CST PE/CST PE/CST CST PE/CST CST CST CST CST CST CST CST CST CST	Gadsden Jefferson Jefferson Jefferson Jefferson Leon	\$ 101,396,26 \$ 109,823,06 \$ 13,088,55 \$ 13,088,55 \$ 3,673,23 \$ 1,867,49 \$ 9,602,51 \$ 3,104,61 \$ 1,692,78 \$ 2,732,52 \$ 6,689,89 \$ 6,689,89 \$ 6,689,59 \$ 6,625,21 \$ 15,598,91 \$ 1,919,86
RESURFACING  R 267 FROM LIBERTY COUNTY LINE TO S OF SR 8 (I-10)  R 10 (US 90) FROM W OF 4 LANE TO DUVAL STREET  R 10 (US 90) FROM JACKSON COUNTY LINE TO BATES ST  R 12 FAIRBANKS RD FROM CR 157 CONCORD RD TO LEON CO LINE - PHASE II  R 63 (US 27) FROM SR 159 TO CR 270 SHADY REST RD  R 10 (US 90) FROM DUVAL ST TO W OF QUINCY CREEK  R 161A DOGTOWN RD FROM CR 161 POINT MILLIGAN RD TO CR 159 SALEM RD Includes adding shoulders.  R 72 PROVIDENCE RD FROM CR 65A JUNIPER CREEK RD TO SR 65 HOSFORD HWY  R 8 (I-10) FROM WEST OF SR 267 TO WEST OF SR 10 (US 90)  R 30 (US 98) FROM WAKULLA COUNTY LINE TO TAYLOR COUNTY LINE  R 158A (OLD LLOYD ROAD) FROM E OF LLOYD CREEK ROAD TO I-10 OVERPASS  R 20 (US 27) FROM WEST OF CR 259 TO WEST OF SR 57 (US 19)  R 59 GAMBLE RD FROM SR 30 (US98) TO CR 259 TRAM RD  R 149 BOSTON HIGHWAY FROM STILL ROAD TO GILEY ROAD - PHASE II Includes adding shoulders.  R 61 (THOMASVILLE HWY) FROM NORTH OF 9TH AVE TO NORTH LIVE OAK DRIVE  R 62 (US 27/MONROE ST) FROM SR 263 (CAPITAL CIRCLE) TO JOHN KNOX ROAD  R 61 (US 319) FROM TIMBERWOLF CROSSING TO GEORGIA STATE LINE  R 61 (US 319) C.C. FROM CENTERVILLE RD TO SR 61 SH TO ARDEN RD  R 66 (US 319) CRAWFORDVILLE RD FR S OF SR 61 SB TO ARDEN RD  R 66 PENSACOLA ST FROM RAILROAD OVERPASS TO SR 366 STADIUM DR  R 61 THOMASVILLE RD FR N OF SR 63 (US 27) MONROE ST TO N OF 9TH AVE (Additional \$4M in BPIA funding)	CST RRU/CST RRU/CST CST CST CST CST CST CST PE/CST CST PE/CST CST PE/CST CST PE/CST CST CST CST CST CST CST CST CST CST	Gadsden Jefferson Jefferson Jefferson Jefferson Jefferson Leon	\$ 109,823,06 \$ 8,687,28 \$ 13,088,55 \$ 3,673,23 \$ 1,867,49 \$ 9,602,51 \$ 3,104,61 \$ 1,692,78 \$ 2,732,52 \$ 6,689,89 \$ 6,689,89 \$ 6,625,21 \$ 15,598,91 \$ 1,919,86
R 267 FROM LIBERTY COUNTY LINE TO S OF SR 8 (I-10)  R 10 (US 90) FROM W OF 4 LANE TO DUVAL STREET  R 10 (US 90) FROM W OF 4 LANE TO DUVAL STREET  R 10 (US 90) FROM JACKSON COUNTY LINE TO BATES ST  R 12 FAIRBANKS RD FROM CR 157 CONCORD RD TO LEON CO LINE - PHASE II  R 63 (US 27) FROM SR 159 TO CR 270 SHADY REST RD  R 10 (US 90) FROM DUVAL ST TO W OF QUINCY CREEK  R 161A DOGTOWN RD FROM CR 161 POINT MILLIGAN RD TO CR 159 SALEM RD Includes adding shoulders.  R 274 PROVIDENCE RD FROM CR 65A JUNIPER CREEK RD TO SR 65 HOSFORD HWY  R 8 (I-10) FROM WEST OF SR 267 TO WEST OF SR 10 (US 90)  R 30 (US 98) FROM WAKULLA COUNTY LINE TO TAYLOR COUNTY LINE  R 158A (OLD LLOYD ROAD) FROM E OF LLOYD CREEK ROAD TO I-10 OVERPASS  R 20 (US 27) FROM WEST OF CR 259 TO WEST OF SR 57 (US 19)  R 59 GAMBLE RD FROM SR 30 (US98) TO CR 259 TRAM RD  R 149 BOSTON HIGHWAY FROM STILL ROAD TO GILEY ROAD - PHASE II Includes adding shoulders.  R 61 (ITHOMASVILLE HWY) FROM NORTH OF 9TH AVE TO NORTH LIVE OAK DRIVE  R 63 (US 27/MONROE ST) FROM SR 263 (CAPITAL CIRCLE) TO JOHN KNOX ROAD  R 61 (US 319) FROM TIMBERWOLF CROSSING TO GEORGIA STATE LINE  R 261 (US 319) C.C. FROM CENTERVILLE RD TO SR 61 THOMASVILLE RD  R 61 (US 319) C.RAWFORDVILLE RD FR S OF SR 61 SB TO ARDEN RD  R 66 (US 319) CRAWFORDVILLE RD FR S OF SR 61 SB TO ARDEN RD  R 66 THOMASVILLE RD FR N OF SR 63 (US 27) MONROE ST TO N OF 9TH AVE (Additional \$4M in BPIA funding)	RRU/CST RRU/CST CST CST CST CST CST CST CST PE/CST CST PE/CST PE/CST PE/CST CST PE/CST CST PE/CST CST CST PE/CST CST CST CST CST CST CST CST CST CST	Gadsden Gadsden Gadsden Gadsden Gadsden Gadsden Gadsden Gadsden Gadsden Jefferson Jefferson Jefferson Jefferson Leon Leon	\$ 8,687,28 \$ 13,088,55 \$ 3,673,23 \$ 1,867,49 \$ 9,602,51 \$ 3,104,61 \$ 1,692,78 \$ 2,732,52 \$ 37,838,52 \$ 6,689,89 \$ 685,26 \$ 6,625,21 \$ 15,598,91 \$ 1,919,86
R 267 FROM LIBERTY COUNTY LINE TO S OF SR 8 (I-10)  R 10 (US 90) FROM W OF 4 LANE TO DUVAL STREET  R 10 (US 90) FROM W OF 4 LANE TO DUVAL STREET  R 10 (US 90) FROM JACKSON COUNTY LINE TO BATES ST  R 12 FAIRBANKS RD FROM CR 157 CONCORD RD TO LEON CO LINE - PHASE II  R 63 (US 27) FROM SR 159 TO CR 270 SHADY REST RD  R 10 (US 90) FROM DUVAL ST TO W OF QUINCY CREEK  R 161A DOGTOWN RD FROM CR 161 POINT MILLIGAN RD TO CR 159 SALEM RD Includes adding shoulders.  R 274 PROVIDENCE RD FROM CR 65A JUNIPER CREEK RD TO SR 65 HOSFORD HWY  R 8 (I-10) FROM WEST OF SR 267 TO WEST OF SR 10 (US 90)  R 30 (US 98) FROM WAKULLA COUNTY LINE TO TAYLOR COUNTY LINE  R 158A (OLD LLOYD ROAD) FROM E OF LLOYD CREEK ROAD TO I-10 OVERPASS  R 20 (US 27) FROM WEST OF CR 259 TO WEST OF SR 57 (US 19)  R 59 GAMBLE RD FROM SR 30 (US98) TO CR 259 TRAM RD  R 149 BOSTON HIGHWAY FROM STILL ROAD TO GILEY ROAD - PHASE II Includes adding shoulders.  R 61 (ITHOMASVILLE HWY) FROM NORTH OF 9TH AVE TO NORTH LIVE OAK DRIVE  R 63 (US 27/MONROE ST) FROM SR 263 (CAPITAL CIRCLE) TO JOHN KNOX ROAD  R 61 (US 319) FROM TIMBERWOLF CROSSING TO GEORGIA STATE LINE  R 261 (US 319) C.C. FROM CENTERVILLE RD TO SR 61 THOMASVILLE RD  R 61 (US 319) C.RAWFORDVILLE RD FR S OF SR 61 SB TO ARDEN RD  R 66 (US 319) CRAWFORDVILLE RD FR S OF SR 61 SB TO ARDEN RD  R 66 THOMASVILLE RD FR N OF SR 63 (US 27) MONROE ST TO N OF 9TH AVE (Additional \$4M in BPIA funding)	RRU/CST RRU/CST CST CST CST CST CST CST CST PE/CST CST PE/CST PE/CST PE/CST CST PE/CST CST PE/CST CST CST PE/CST CST CST CST CST CST CST CST CST CST	Gadsden Gadsden Gadsden Gadsden Gadsden Gadsden Gadsden Gadsden Gadsden Jefferson Jefferson Jefferson Jefferson Leon Leon	\$ 13,088,55 \$ 3,673,23 \$ 1,867,49 \$ 9,602,51 \$ 3,104,61 \$ 1,692,78 \$ 2,732,52 \$ 37,838,52 \$ 6,689,89 \$ 685,26 \$ 6,625,21 \$ 15,598,91 \$ 1,919,86
R 10 (US 90) FROM W OF 4 LANE TO DUVAL STREET R 10 (US 90) FROM JACKSON COUNTY LINE TO BATES ST R 12 FAIRBANKS RD FROM CR 157 CONCORD RD TO LEON CO LINE - PHASE II R 63 (US 27) FROM SR 159 TO CR 270 SHADY REST RD R 10 (US 90) FROM DUVAL ST TO W OF QUINCY CREEK R 161A DOGTOWN RD FROM CR 161 POINT MILLIGAN RD TO CR 159 SALEM RD Includes adding shoulders. R 274 PROVIDENCE RD FROM CR 65A JUNIPER CREEK RD TO SR 65 HOSFORD HWY R 8 (I-10) FROM WEST OF SR 267 TO WEST OF SR 10 (US 90) R 30 (US 98) FROM WAKULLA COUNTY LINE TO TAYLOR COUNTY LINE R 158A (OLD LLOYD ROAD) FROM E OF LLOYD CREEK ROAD TO I-10 OVERPASS R 20 (US 27) FROM WEST OF CR 259 TO WEST OF SR 7 (US 19) R 59 GAMBLE RD FROM SR 30 (US98) TO CR 259 TRAM RD R 149 BOSTON HIGHWAY FROM STILL ROAD TO GILEY ROAD - PHASE II Includes adding shoulders. R 61 (THOMASVILLE HWY) FROM NORTH OF 9TH AVE TO NORTH LIVE OAK DRIVE R 63 (US 27/MONROE ST) FROM SR 263 (CAPITAL CIRCLE) TO JOHN KNOX ROAD R 61 (US 319) FROM TIMBERWOLF CROSSING TO GEORGIA STATE LINE R 261 (US 319) C.C. FROM CENTERVILLE RD TO SR 61 THOMASVILLE RD R 61 (US 319) C.R. FROM CENTERVILLE RD TO SR 61 SB TO ARDEN RD R 66 (US 319) CRAWFORDVILLE RD FR S OF SR 61 SB TO ARDEN RD R 66 THOMASVILLE RD FR N OF SR 63 (US 27) MONROE ST TO N OF 9TH AVE (Additional \$4M in BPIA funding)	RRU/CST RRU/CST CST CST CST CST CST CST CST PE/CST CST PE/CST PE/CST PE/CST CST PE/CST CST PE/CST CST CST PE/CST CST CST CST CST CST CST CST CST CST	Gadsden Gadsden Gadsden Gadsden Gadsden Gadsden Gadsden Gadsden Gadsden Jefferson Jefferson Jefferson Jefferson Leon Leon	\$ 13,088,55 \$ 3,673,23 \$ 1,867,49 \$ 9,602,51 \$ 3,104,61 \$ 1,692,78 \$ 2,732,52 \$ 37,838,52 \$ 6,689,89 \$ 685,26 \$ 6,625,21 \$ 15,598,91 \$ 1,919,86
R 10 (US 90) FROM JACKSON COUNTY LINE TO BATES ST  R 12 FAIRBANKS RD FROM CR 157 CONCORD RD TO LEON CO LINE - PHASE II  R 63 (US 27) FROM SR 159 TO CR 270 SHADY REST RD  R 10 (US 90) FROM DUVAL ST TO W OF QUINCY CREEK  R 161 A DOGTOWN RD FROM CR 161 POINT MILLIGAN RD TO CR 159 SALEM RD Includes adding shoulders.  R 274 PROVIDENCE RD FROM CR 65A JUNIPER CREEK RD TO SR 65 HOSFORD HWY  R 8 (I-10) FROM WEST OF SR 267 TO WEST OF SR 10 (US 90)  R 30 (US 98) FROM WAKULLA COUNTY LINE TO TAYLOR COUNTY LINE  R 158A (OLD LLOYD ROAD) FROM E OF LLOYD CREEK ROAD TO I-10 OVERPASS  R 20 (US 27) FROM WEST OF CR 259 TO WEST OF SR 57 (US 19)  R 59 GAMBLE RD FROM SR 30 (US98) TO CR 259 TRAM RD  R 149 BOSTON HIGHWAY FROM STILL ROAD TO GILEY ROAD - PHASE II Includes adding shoulders.  R 61 (THOMASVILLE HWY) FROM NORTH OF 9TH AVE TO NORTH LIVE OAK DRIVE  R 63 (US 27/MONROE ST) FROM SR 263 (CAPITAL CIRCLE) TO JOHN KNOX ROAD  R 61 (US 319) FROM TIMBERWOLF CROSSING TO GEORGIA STATE LINE  R 61 (US 319) C.C. FROM CENTERVILLE RD TO SR 61 THOMASVILLE RD  R 61 (US 319) C.RAWFORDVILLE RD FR S OF SR 61 SB TO ARDEN RD  R 66 (US 319) CRAWFORDVILLE RD FR S OF SR 61 SB TO ARDEN RD  R 66 PENSACOLA ST FROM RAILROAD OVERPASS TO SR 366 STADIUM DR  R 61 THOMASVILLE RD FR N OF SR 63 (US 27) MONROE ST TO N OF 9TH AVE (Additional \$4M in BPIA funding)	RRU/CST  CST  CST  CST  CST  CST  PE/CST  CST  CST  CST  PE/CST  PE/CST  PE/CST  CST  PE/CST  CST  CST  CST  CST  CST  CST  CST	Gadsden Gadsden Gadsden Gadsden Gadsden Gadsden Gadsden Jefferson Jefferson Jefferson Jefferson Leon	\$ 3,673,23 \$ 1,867,49 \$ 9,602,51 \$ 3,104,61 \$ 1,692,78 \$ 2,732,52 \$ 37,838,52 \$ 6,689,89 \$ 685,26 \$ 6,625,21 \$ 15,598,91 \$ 1,919,86
R 12 FAIRBANKS RD FROM CR 157 CONCORD RD TO LEON CO LINE - PHASE II  R 63 (US 27) FROM SR 159 TO CR 270 SHADY REST RD  R 10 (US 90) FROM DUVAL ST TO W OF QUINCY CREEK  R 161 DOGTOWN RD FROM CR 161 POINT MILLIGAN RD TO CR 159 SALEM RD Includes adding shoulders.  R 274 PROVIDENCE RD FROM CR 65A JUNIPER CREEK RD TO SR 65 HOSFORD HWY  R 8 (I-10) FROM WEST OF SR 267 TO WEST OF SR 10 (US 90)  R 30 (US 98) FROM WAKULLA COUNTY LINE TO TAYLOR COUNTY LINE  R 158A (OLD LLOYD ROAD) FROM E OF LLOYD CREEK ROAD TO I-10 OVERPASS  R 20 (US 27) FROM WEST OF CR 259 TO WEST OF SR 57 (US 19)  R 59 GAMBLE RD FROM SR 30 (US98) TO CR 259 TRAM RD  R 149 BOSTON HIGHWAY FROM STILL ROAD TO GILEY ROAD - PHASE II Includes adding shoulders.  R 61 (THOMASVILLE HWY) FROM NORTH OF 9TH AVE TO NORTH LIVE OAK DRIVE  R 63 (US 27/MONROE ST) FROM SR 263 (CAPITAL CIRCLE) TO JOHN KNOX ROAD  R 61 (US 319) FROM TIMBERWOLF CROSSING TO GEORGIA STATE LINE  R 621 (US 319) C.C. FROM CENTERVILLE RD TO SR 61 THOMASVILLE RD  R 61 (US 319) CRAWFORDVILLE RD FR S OF SR 61 SB TO ARDEN RD  R 66 (US 319) CRAWFORDVILLE RD FR S OF SR 61 SB TO ARDEN RD  R 66 PENSACOLA ST FROM RAILROAD OVERPASS TO SR 366 STADIUM DR  R 61 THOMASVILLE RD FR N OF SR 63 (US 27) MONROE ST TO N OF 9TH AVE (Additional \$4M in BPIA funding)	CST CST CST CST CST PE/CST CST CST CST CST CST PE/CST CST PE/CST PE/CST PE/CST CST PE/CST CST PE/CST CST	Gadsden Gadsden Gadsden Gadsden Gadsden Gadsden Jefferson Jefferson Jefferson Leon Leon	\$ 1,867,49 \$ 9,602,51 \$ 3,104,61 \$ 1,692,78 \$ 2,732,52 \$ 37,838,52 \$ 6,689,89 \$ 685,26 \$ 6,625,21 \$ 15,598,91 \$ 1,919,86
R 63 (US 27) FROM SR 159 TO CR 270 SHADY REST RD R 10 (US 90) FROM DUVAL ST TO W OF QUINCY CREEK R 161 A DOGTOWN RD FROM CR 161 POINT MILLIGAN RD TO CR 159 SALEM RD Includes adding shoulders. R 274 PROVIDENCE RD FROM CR 65A JUNIPER CREEK RD TO SR 65 HOSFORD HWY R 8 (I-10) FROM WEST OF SR 267 TO WEST OF SR 10 (US 90) R 30 (US 98) FROM WAKULLA COUNTY LINE TO TAYLOR COUNTY LINE R 158A (OLD LLOYD ROAD) FROM E OF LLOYD CREEK ROAD TO I-10 OVERPASS R 20 (US 27) FROM WEST OF CR 259 TO WEST OF SR 57 (US 19) R 59 GAMBLE RD FROM SR 30 (US98) TO CR 259 TRAM RD R 149 BOSTON HIGHWAY FROM STILL ROAD TO GILEY ROAD - PHASE II Includes adding shoulders. R 61 (THOMASVILLE HWY) FROM NORTH OF 9TH AVE TO NORTH LIVE OAK DRIVE R 63 (US 27/MONROE ST) FROM SR 263 (CAPITAL CIRCLE) TO JOHN KNOX ROAD R 61 (US 319) FROM TIMBERWOLF CROSSING TO GEORGIA STATE LINE R 261 (US 319) C.C. FROM CENTERVILLE RD TO SR 61 THOMASVILLE RD R 61 (US 319) C.RAWFORDVILLE RD FR S OF SR 61 SB TO ARDEN RD R 66 (US 319) CRAWFORDVILLE RD FR S OF SR 61 SB TO ARDEN RD R 66 PENSACOLA ST FROM RAILROAD OVERPASS TO SR 366 STADIUM DR R 61 THOMASVILLE RD FR N OF SR 63 (US 27) MONROE ST TO N OF 9TH AVE (Additional \$4M in BPIA funding)	CST CST CST CST PE/CST CST PE/CST CST PE/CST PE/CST CST PE/CST CST PE/CST CST CST PE/CST CST CST CST CST CST CST CST CST CST	Gadsden Gadsden Gadsden Gadsden Gadsden Jefferson Jefferson Jefferson Jefferson Leon	\$ 9,602,51 \$ 3,104,61 \$ 1,692,78 \$ 2,732,52 \$ 37,838,52 \$ 6,689,89 \$ 685,26 \$ 6,625,21 \$ 15,598,91 \$ 1,919,86
R 10 (US 90) FROM DUVAL ST TO W OF QUINCY CREEK R 161A DOGTOWN RD FROM CR 161 POINT MILLIGAN RD TO CR 159 SALEM RD Includes adding shoulders. R 274 PROVIDENCE RD FROM CR 65A JUNIPER CREEK RD TO SR 65 HOSFORD HWY R 8 (I-10) FROM WEST OF SR 267 TO WEST OF SR 10 (US 90) R 30 (US 98) FROM WAKULLA COUNTY LINE TO TAYLOR COUNTY LINE R 158A (OLD LLOYD ROAD) FROM E OF LLOYD CREEK ROAD TO I-10 OVERPASS R 20 (US 27) FROM WEST OF CR 259 TO WEST OF SR 57 (US 19) R 59 GAMBLE RD FROM SR 30 (US98) TO CR 259 TRAM RD R 149 BOSTON HIGHWAY FROM STILL ROAD TO GILEY ROAD - PHASE II Includes adding shoulders. R 61 (THOMASVILLE HWY) FROM NORTH OF 9TH AVE TO NORTH LIVE OAK DRIVE R 63 (US 27/MONROE ST) FROM SR 263 (CAPITAL CIRCLE) TO JOHN KNOX ROAD R 61 (US 319) FROM TIMBERWOLF CROSSING TO GEORGIA STATE LINE R 261 (US 319) C.C. FROM CENTERVILLE RD TO SR 61 THOMASVILLE RD R 61 (US 319) CRAWFORDVILLE RD FR S OF SR 61 SB TO ARDEN RD R 66 (US 319) CRAWFORDVILLE RD FR S OF SR 61 SB TO ARDEN RD R 66 PENSACOLA ST FROM RAILROAD OVERPASS TO SR 366 STADIUM DR R 61 THOMASVILLE RD FR N OF SR 63 (US 27) MONROE ST TO N OF 9TH AVE (Additional \$4M in BPIA funding)	CST CST CST PE/CST CST CST PE/CST CST PE/CST PE/CST PE/CST PE/CST CST PE/CST CST PE/CST CST	Gadsden Gadsden Gadsden Gadsden Jefferson Jefferson Jefferson Jefferson Jefferson Leon	\$ 3,104,61 \$ 1,692,78 \$ 2,732,52 \$ 37,838,52 \$ 6,689,89 \$ 685,26 \$ 6,625,21 \$ 15,598,91 \$ 1,919,86
R 161A DOGTOWN RD FROM CR 161 POINT MILLIGAN RD TO CR 159 SALEM RD Includes adding shoulders.  R 274 PROVIDENCE RD FROM CR 65A JUNIPER CREEK RD TO SR 65 HOSFORD HWY  R 8 (I-10) FROM WEST OF SR 267 TO WEST OF SR 10 (US 90)  R 30 (US 98) FROM WAKULLA COUNTY LINE TO TAYLOR COUNTY LINE  R 158A (OLD LLOYD ROAD) FROM E OF LLOYD CREEK ROAD TO I-10 OVERPASS  R 20 (US 27) FROM WEST OF CR 259 TO WEST OF SR 57 (US 19)  R 59 GAMBLE RD FROM SR 30 (US98) TO CR 259 TRAM RD  R 149 BOSTON HIGHWAY FROM STILL ROAD TO GILEY ROAD - PHASE II Includes adding shoulders.  R 61 (THOMASVILLE HWY) FROM NORTH OF 9TH AVE TO NORTH LIVE OAK DRIVE  R 63 (US 27/MONROE ST) FROM SR 263 (CAPITAL CIRCLE) TO JOHN KNOX ROAD  R 61 (US 319) FROM TIMBERWOLF CROSSING TO GEORGIA STATE LINE  R 621 (US 319) C.C. FROM CENTERVILLE RD TO SR 61 THOMASVILLE RD  R 64 (US 319) CRAWFORDVILLE RD FR S OF SR 61 SB TO ARDEN RD  R 66 PENSACOLA ST FROM RAILROAD OVERPASS TO SR 366 STADIUM DR  R 61 THOMASVILLE RD FR N OF SR 63 (US 27) MONROE ST TO N OF 9TH AVE (Additional \$4M in BPIA funding)	CST CST PE/CST CST CST PE/CST PE/CST PE/CST PE/CST PE/CST PE/CST CST PE/CST CST	Gadsden Gadsden Gadsden Jefferson Jefferson Jefferson Jefferson Jefferson Leon	\$ 1,692,78 \$ 2,732,52 \$ 37,838,52 \$ 6,689,89 \$ 685,26 \$ 6,625,21 \$ 15,598,91 \$ 1,919,86
R 274 PROVIDENCE RD FROM CR 65A JUNIPER CREEK RD TO SR 65 HOSFORD HWY  R 8 (I-10) FROM WEST OF SR 267 TO WEST OF SR 10 (US 90)  R 30 (US 98) FROM WAKULLA COUNTY LINE TO TAYLOR COUNTY LINE  R 158A (OLD LLOYD ROAD) FROM E OF LLOYD CREEK ROAD TO I-10 OVERPASS  R 20 (US 27) FROM WEST OF CR 259 TO WEST OF SR 57 (US 19)  R 59 GAMBLE RD FROM SR 30 (US98) TO CR 259 TRAM RD  R 149 BOSTON HIGHWAY FROM STILL ROAD TO GILEY ROAD - PHASE II Includes adding shoulders.  R 61 (THOMASVILLE HWY) FROM NORTH OF 9TH AVE TO NORTH LIVE OAK DRIVE  R 63 (US 27/MONROE ST) FROM SR 263 (CAPITAL CIRCLE) TO JOHN KNOX ROAD  R 61 (US 319) FROM TIMBERWOLF CROSSING TO GEORGIA STATE LINE  R 261 (US 319) C.C. FROM CENTERVILLE RD TO SR 61 THOMASVILLE RD  R 61 (US 319) CRAWFORDVILLE RD FR S OF SR 61 SB TO ARDEN RD  R 366 PENSACOLA ST FROM RAILROAD OVERPASS TO SR 366 STADIUM DR  R 61 THOMASVILLE RD FR N OF SR 63 (US 27) MONROE ST TO N OF 9TH AVE (Additional \$4M in BPIA funding)	CST PE/CST CST CST PE/CST PE/CST CST PE/CST PE/CST PE/CST CST CST	Gadsden Gadsden Jefferson Jefferson Jefferson Jefferson Jefferson Leon Leon	\$ 2,732,52 \$ 37,838,52 \$ 6,689,89 \$ 685,26 \$ 6,625,21 \$ 15,598,91 \$ 1,919,86
R 8 (I-10) FROM WEST OF SR 267 TO WEST OF SR 10 (US 90)  R 30 (US 98) FROM WAKULLA COUNTY LINE TO TAYLOR COUNTY LINE  R 158A (OLD LLOYD ROAD) FROM E OF LLOYD CREEK ROAD TO I-10 OVERPASS  R 20 (US 27) FROM WEST OF CR 259 TO WEST OF SR 57 (US 19)  R 59 GAMBLE RD FROM SR 30 (US98) TO CR 259 TRAM RD  R 149 BOSTON HIGHWAY FROM STILL ROAD TO GILEY ROAD - PHASE II Includes adding shoulders.  R 61 (THOMASVILLE HWY) FROM NORTH OF 9TH AVE TO NORTH LIVE OAK DRIVE  R 63 (US 27/MONROE ST) FROM SR 263 (CAPITAL CIRCLE) TO JOHN KNOX ROAD  R 61 (US 319) FROM TIMBERWOLF CROSSING TO GEORGIA STATE LINE  R 261 (US 319) C.C. FROM CENTERVILLE RD TO SR 61 THOMASVILLE RD  R 61 (US 319) CRAWFORDVILLE RD FR S OF SR 61 SB TO ARDEN RD  R 366 PENSACOLA ST FROM RAILROAD OVERPASS TO SR 366 STADIUM DR  R 61 THOMASVILLE RD FR N OF SR 63 (US 27) MONROE ST TO N OF 9TH AVE (Additional \$4M in BPIA funding)	PE/CST CST PE/CST PE/CST CST PE/CST PE/CST PE/CST CST PE/CST CST	Gadsden Jefferson Jefferson Jefferson Jefferson Jefferson Jefferson Leon	\$ 37,838,52 \$ 6,689,89 \$ 685,26 \$ 6,625,21 \$ 15,598,91 \$ 1,919,86
R 8 (I-10) FROM WEST OF SR 267 TO WEST OF SR 10 (US 90)  R 30 (US 98) FROM WAKULLA COUNTY LINE TO TAYLOR COUNTY LINE  R 158A (OLD LLOYD ROAD) FROM E OF LLOYD CREEK ROAD TO I-10 OVERPASS  R 20 (US 27) FROM WEST OF CR 259 TO WEST OF SR 57 (US 19)  R 59 GAMBLE RD FROM SR 30 (US98) TO CR 259 TRAM RD  R 149 BOSTON HIGHWAY FROM STILL ROAD TO GILEY ROAD - PHASE II Includes adding shoulders.  R 61 (THOMASVILLE HWY) FROM NORTH OF 9TH AVE TO NORTH LIVE OAK DRIVE  R 63 (US 27/MONROE ST) FROM SR 263 (CAPITAL CIRCLE) TO JOHN KNOX ROAD  R 61 (US 319) FROM TIMBERWOLF CROSSING TO GEORGIA STATE LINE  R 261 (US 319) C.C. FROM CENTERVILLE RD TO SR 61 THOMASVILLE RD  R 61 (US 319) CRAWFORDVILLE RD FR S OF SR 61 SB TO ARDEN RD  R 366 PENSACOLA ST FROM RAILROAD OVERPASS TO SR 366 STADIUM DR  R 61 THOMASVILLE RD FR N OF SR 63 (US 27) MONROE ST TO N OF 9TH AVE (Additional \$4M in BPIA funding)	CST CST PE/CST PE/CST CST PE/CST PE/CST CST CST	Jefferson Jefferson Jefferson Jefferson Jefferson Leon Leon	\$ 6,689,89 \$ 685,26 \$ 6,625,21 \$ 15,598,91 \$ 1,919,86
R 30 (US 98) FROM WAKULLA COUNTY LINE TO TAYLOR COUNTY LINE  R 158A (OLD LLOYD ROAD) FROM E OF LLOYD CREEK ROAD TO I-10 OVERPASS  R 20 (US 27) FROM WEST OF CR 259 TO WEST OF SR 57 (US 19)  R 59 GAMBLE RD FROM SR 30 (US98) TO CR 259 TRAM RD  R 149 BOSTON HIGHWAY FROM STILL ROAD TO GILEY ROAD - PHASE II Includes adding shoulders.  R 61 (THOMASVILLE HWY) FROM NORTH OF 9TH AVE TO NORTH LIVE OAK DRIVE  R 63 (US 27/MONROE ST) FROM SR 263 (CAPITAL CIRCLE) TO JOHN KNOX ROAD  R 61 (US 319) FROM TIMBERWOLF CROSSING TO GEORGIA STATE LINE  R 261 (US 319) C.C. FROM CENTERVILLE RD TO SR 61 THOMASVILLE RD  R 61 (US 319) CRAWFORDVILLE RD FR S OF SR 61 SB TO ARDEN RD  R 66 (US 319) CRAWFORDVILLE RD FR S OF SR 61 SB TO ARDEN RD  R 366 PENSACOLA ST FROM RAILROAD OVERPASS TO SR 366 STADIUM DR  R 61 THOMASVILLE RD FR N OF SR 63 (US 27) MONROE ST TO N OF 9TH AVE (Additional \$4M in BPIA funding)	CST PE/CST PE/CST CST PE/CST PE/CST CST CST	Jefferson Jefferson Jefferson Jefferson Leon Leon	\$ 685,26 \$ 6,625,21 \$ 15,598,91 \$ 1,919,86
IR 158A (OLD LLOYD ROAD) FROM E OF LLOYD CREEK ROAD TO I-10 OVERPASS  R 20 (US 27) FROM WEST OF CR 259 TO WEST OF SR 57 (US 19)  R 59 GAMBLE RD FROM SR 30 (US98) TO CR 259 TRAM RD  IR 149 BOSTON HIGHWAY FROM STILL ROAD TO GILEY ROAD - PHASE II Includes adding shoulders.  R 61 (THOMASVILLE HWY) FROM NORTH OF 9TH AVE TO NORTH LIVE OAK DRIVE  R 63 (US 27/MONROE ST) FROM SR 263 (CAPITAL CIRCLE) TO JOHN KNOX ROAD  R 61 (US 319) FROM TIMBERWOLF CROSSING TO GEORGIA STATE LINE  R 261 (US 319) C.C. FROM CENTERVILLE RD TO SR 61 THOMASVILLE RD  R 61 (US 319) CRAWFORDVILLE RD FR S OF SR 61 SB TO ARDEN RD  R 66 (US 319) CRAWFORDVILLE RD FR S OF SR 61 SB TO ARDEN RD  R 366 PENSACOLA ST FROM RAILROAD OVERPASS TO SR 366 STADIUM DR  R 61 THOMASVILLE RD FR N OF SR 63 (US 27) MONROE ST TO N OF 9TH AVE (Additional \$4M in BPIA funding)	CST PE/CST PE/CST CST PE/CST PE/CST CST CST	Jefferson Jefferson Jefferson Jefferson Leon Leon	\$ 685,26 \$ 6,625,21 \$ 15,598,91 \$ 1,919,86
R 20 (US 27) FROM WEST OF CR 259 TO WEST OF SR 57 (US 19)  R 59 GAMBLE RD FROM SR 30 (US98) TO CR 259 TRAM RD  R 149 BOSTON HIGHWAY FROM STILL ROAD TO GILEY ROAD - PHASE II Includes adding shoulders.  R 61 (HOMASVILLE HWY) FROM NORTH OF 9TH AVE TO NORTH LIVE OAK DRIVE  R 63 (US 27/MONROE ST) FROM SR 263 (CAPITAL CIRCLE) TO JOHN KNOX ROAD  R 61 (US 319) FROM TIMBERWOLF CROSSING TO GEORGIA STATE LINE  R 261 (US 319) C.C. FROM CENTERVILLE RD TO SR 61 THOMASVILLE RD  R 61 (US 319) CRAWFORDVILLE RD FR S OF SR 61 SB TO ARDEN RD  R 366 PENSACOLA ST FROM RAILROAD OVERPASS TO SR 366 STADIUM DR  R 61 THOMASVILLE RD FR N OF SR 63 (US 27) MONROE ST TO N OF 9TH AVE (Additional \$4M in BPIA funding)	PE/CST PE/CST CST PE/CST PE/CST CST	Jefferson Jefferson Jefferson Leon Leon	\$ 6,625,21 \$ 15,598,91 \$ 1,919,86
R 59 GAMBLE RD FROM SR 30 (US98) TO CR 259 TRAM RD  R 149 BOSTON HIGHWAY FROM STILL ROAD TO GILEY ROAD - PHASE II Includes adding shoulders.  R 61 (THOMASVILLE HWY) FROM NORTH OF 9TH AVE TO NORTH LIVE OAK DRIVE  R 63 (US 27/MONROE ST) FROM SR 263 (CAPITAL CIRCLE) TO JOHN KNOX ROAD  R 61 (US 319) FROM TIMBERWOLF CROSSING TO GEORGIA STATE LINE  R 261 (US 319) C.C. FROM CENTERVILLE RD TO SR 61 THOMASVILLE RD  R 61 (US 319) CRAWFORDVILLE RD FR S OF SR 61 SB TO ARDEN RD  R 366 PENSACOLA ST FROM RAILROAD OVERPASS TO SR 366 STADIUM DR  R 61 THOMASVILLE RD FR N OF SR 63 (US 27) MONROE ST TO N OF 9TH AVE (Additional \$4M in BPIA funding)	PE/CST CST PE/CST PE/CST CST	Jefferson Jefferson Leon Leon	\$ 15,598,91 \$ 1,919,86
R 149 BOSTON HIGHWAY FROM STILL ROAD TO GILEY ROAD - PHASE II Includes adding shoulders.  R 61 (THOMASVILLE HWY) FROM NORTH OF 9TH AVE TO NORTH LIVE OAK DRIVE  R 63 (US 27/MONROE ST) FROM SR 263 (CAPITAL CIRCLE) TO JOHN KNOX ROAD  R 61 (US 319) FROM TIMBERWOLF CROSSING TO GEORGIA STATE LINE  R 261 (US 319) C.C. FROM CENTERVILLE RD TO SR 61 THOMASVILLE RD  R 61 (US 319) CRAWFORDVILLE RD FR S OF SR 61 SB TO ARDEN RD  R 366 PENSACOLA ST FROM RAILROAD OVERPASS TO SR 366 STADIUM DR  R 61 THOMASVILLE RD FR N OF SR 63 (US 27) MONROE ST TO N OF 9TH AVE (Additional \$4M in BPIA funding)	CST PE/CST PE/CST CST	Jefferson Leon Leon	\$ 1,919,86
R 61 (THOMASVILLE HWY) FROM NORTH OF 9TH AVE TO NORTH LIVE OAK DRIVE  R 63 (US 27/MONROE ST) FROM SR 263 (CAPITAL CIRCLE) TO JOHN KNOX ROAD  R 61 (US 319) FROM TIMBERWOLF CROSSING TO GEORGIA STATE LINE  R 261 (US 319) C.C. FROM CENTERVILLE RD TO SR 61 THOMASVILLE RD  R 61 (US 319) CRAWFORDVILLE RD FR S OF SR 61 SB TO ARDEN RD  R 366 PENSACOLA ST FROM RAILROAD OVERPASS TO SR 366 STADIUM DR  R 61 THOMASVILLE RD FR N OF SR 63 (US 27) MONROE ST TO N OF 9TH AVE (Additional \$4M in BPIA funding)	PE/CST PE/CST CST	Leon Leon	
R 63 (US 27/MONROE ST) FROM SR 263 (CAPITAL CIRCLE) TO JOHN KNOX ROAD  R 61 (US 319) FROM TIMBERWOLF CROSSING TO GEORGIA STATE LINE  R 261 (US 319) C.C. FROM CENTERVILLE RD TO SR 61 THOMASVILLE RD  R 61 (US 319) CRAWFORDVILLE RD FR S OF SR 61 SB TO ARDEN RD  R 366 PENSACOLA ST FROM RAILROAD OVERPASS TO SR 366 STADIUM DR  R 61 THOMASVILLE RD FR N OF SR 63 (US 27) MONROE ST TO N OF 9TH AVE (Additional \$4M in BPIA funding)	PE/CST CST	Leon	7 17,177,23
R 61 (US 319) FROM TIMBERWOLF CROSSING TO GEORGIA STATE LINE R 261 (US 319) C.C. FROM CENTERVILLE RD TO SR 61 THOMASVILLE RD R 61 (US 319) CRAWFORDVILLE RD FR S OF SR 61 SB TO ARDEN RD R 366 PENSACOLA ST FROM RAILROAD OVERPASS TO SR 366 STADIUM DR R 61 THOMASVILLE RD FR N OF SR 63 (US 27) MONROE ST TO N OF 9TH AVE (Additional \$4M in BPIA funding)	CST		\$ 21,064,52
R 261 (US 319) C.C. FROM CENTERVILLE RD TO SR 61 THOMASVILLE RD R 61 (US 319) CRAWFORDVILLE RD FR S OF SR 61 SB TO ARDEN RD R 366 PENSACOLA ST FROM RAILROAD OVERPASS TO SR 366 STADIUM DR R 61 THOMASVILLE RD FR N OF SR 63 (US 27) MONROE ST TO N OF 9TH AVE (Additional \$4M in BPIA funding)			\$ 16,660,88
R 61 (US 319) CRAWFORDVILLE RD FR S OF SR 61 SB TO ARDEN RD R 366 PENSACOLA ST FROM RAILROAD OVERPASS TO SR 366 STADIUM DR R 61 THOMASVILLE RD FR N OF SR 63 (US 27) MONROE ST TO N OF 9TH AVE (Additional \$4M in BPIA funding)		Leon	\$ 8,050,14
R 366 PENSACOLA ST FROM RAILROAD OVERPASS TO SR 366 STADIUM DR R 61 THOMASVILLE RD FR N OF SR 63 (US 27) MONROE ST TO N OF 9TH AVE (Additional \$4M in BPIA funding)	RRU/CST	Leon	\$ 7,423,52
R 61 THOMASVILLE RD FR N OF SR 63 (US 27) MONROE ST TO N OF 9TH AVE (Additional \$4M in BPIA funding)			. , .,.
	RRU/CST	Leon	\$ 13,262,17
	RRU/CST	Leon	\$ 1,926,36
R 263 CAP CIR NW FROM S OF SR 10 (US 90) TENN ST TO N OF SR 8 (I-10)	CST	Leon	\$ 6,075,76
R 10 (US 90/MAHAN DR) FROM CR 0353 (DEMPSEY MAYO ROAD) TO APEX DRIVE	PE/CST	Leon	\$ 9,593,48
R 8 (I-10) FROM W OF OLD BAINBRIDGE RD TO W OF OLSON RD	CST	Leon	\$ 26,295,84
R 10 (US 90) TENN ST FR SR 61 (US 27) MONROE ST TO SR 265 MAGNOLIA DR	RRU/CST	Leon	\$ 9,028,99
R 8 (I-10) FROM W OF OLSON RD TO E OF SR 10 (US 90) MAHAN DRIVE	CST	Leon	\$ 16,077,48
R 61 S MONROE ST FROM PERKINS ST TO N OF JEFFERSON ST	RRU/CST	Leon	\$ 8,578,07
R 366 STADIUM DRIVE FROM PENSACOLA ST TO GAINES ST	RRU/CST	Leon	\$ 2,787,05
R 61 / 363 (CRAWFORDVILLE HWY/ADAMS ST) FROM ARDEN RD TO GAINES ST	RRU/CST	Leon	\$ 10,397,59
R 263 (US 319) C.C. SW FROM SR 363 (US 27) WOODVILLE TO E OF SR 61	PE/CST	Leon	\$ 4,035,55
R 369 (US 319) FROM (US 319) NB OFF RAMP TO S OF EAST IVAN ROAD	CST	Wakulla	\$ 5,291,64
VHIDDON LAKE RD FROM SR 61 (US319) CRAWFORDVILLE RD TO STOKLEY RD	CST	Wakulla	\$ 573,83
R 267 BLOXHAM CUTOFF ROAD TO SR 61 WAKULLA SPRINGS	CST	Wakulla	\$ 1,214,88
			\$ 296,291,81
SAFETY AND TRANSPORTATION MANAGEMENT SYSTEMS		•	•
R 0346 (VELDA DAIRY RD/OX BOTTOM RD) INTERSECTION REALIGNMENT	CST	Leon	\$ 1,500,00
R 8 (I-10) LEON COUNTY REST AREA TRUCK PARKING AVAILABILITY	CST	Leon	\$ 2,000,00
R 10 (US 90) W TENNESSEE ST FROM CALIARK ST TO W BREVARD ST	CST	Leon	\$ 1,068,03
R 0361 OLD BAINBRIDGE RD @ SR 263 CAPITAL CIRCLE	CST	Leon	\$ 862,17
			\$ 5,430,21
TRANSPORTATION PLANNING			
RTPA PLANNING	PLAN	Leon	\$ 3,260,66
/POAC PLANNING	PLAN	Leon	\$ 4,000,00
			\$ 7,260,66
tems in Red are projects identified on the CRTPA's Project Priority Lists			7 ,,200,00
he totals for the Counties include funding for maintenance, FDOT facility and miscellaneous capital improvem	Total	\$576,736,825	.00

PROJECT TYPE	1PHASE	COUNTY	FUNDING
MULTIMODAL			
SR 10 (US 90) FROM PEDRICK ROAD TO JEFFERSON COUNTY LINE (Multi-use Trail)	PE	Leon	\$ 11,501,000
SR 63 (US 27) MONROE ST FROM LAKESHORE DRIVE TO JOHN KNOX RD Sidewalk	CST	Leon	\$ 5,239,815
SABAL PALMS ELEMENTARY SAFE ROUTES TO SCHOOL (SR2S) Sidewalks	CST	Leon	\$ 510,219
WOODVILLE PREK-8 CANYON CREEK SR2S Sidewalk	PE	Leon	\$ 288,670
CALLEN STREET FROM WALCOTT STREET TO POTTSDAMER ST SR2S Sidewalk	PE/CST	Leon	\$ 677,584
PAUL RUSSELL RD FROM MONDAY RD TO SR 20 (US 27) APALACHEE PARKWAY Sidewalk	CST	Leon	\$ 2,919,120
CR 2196 OLD ST AUGUSTINE RD FROM LAFAYETTE ST TO PAUL RUSSELL RD Sidewalk	CST	Leon	\$ 1,417,087
LAKEWOOD DR, SKYLARK AVE & FALCON DR FAIRVIEW MIDDLE SCHOOL SR2S Sidewalks	PE/CST	Leon	\$ 534,831
DR. MLK JR MEMORIAL RD FROM REHWINKEL RD TO MALLARD POND CIRCLE	CST	Wakulla	\$ 826,367
TOTAL			\$ 23,914,693
AVIATION			, ,,,,,,,,,,,,,,,,,,,,,,,,,,,,,,,,,,,,,
ENVIRONMENTAL, DESIGN & CONSTRUCTION OF APRON AREA	CAP	Gadsden	\$ 800,000
ENVIRONMENTAL/DESIGN OF T-HANGARS & TAXILANE	OPS	Gadsden	\$ 550,000
TAXIWAY REHABILITATION – CONSTRUCTION AND INSPECTION	CST	Gadsden	\$ 700,000
ACCESS & ROADWAY REALIGNMENT PH II	CST	Leon	\$ 4,000,000
PASSENGER PROCESSING FACILITY	CST	Leon	\$ 4,185,072
TERMINAL LANDSIDE RESTROOM RENOVATION	CST	Leon	\$ 1,500,000
TERMINAL IMPROVEMENTS - ELEVATOR AND AIR HANDLER	CST	Leon	\$ 1,800,000
DESIGN VARIOUS COMPONENTS & LIGHTING	CST	Leon	\$ 3,500,000
CONSTRUCT PARKING LOT REHAB/UPGRADES	CST	Leon	\$ 1,500,000
CONSTRUCT AIRFIELD/LIGHTING IMPROVEMENTS	CST	Leon	\$ 1,100,000
AIR CARRIER APRON IMPROVEMENTS	CST		
	CSI	Leon	\$ 1,100,000
TRANSIT			\$ 20,735,072
BIG BEND TRANSIT COMMUTER ROUTE Annual State Match Funding	OPS	Gadsden/Jeffer	\$ 111,108
BIG BEND TRANSIT COMMUTER ASSISTANCE OPERATIONS	OPS	Leon	\$ 200,554
NON-URBANIZED AREA 5311 OPERATING/ADMININSTRATIVE ASSISTANCE	OPS	Leon	\$ 3,296,124
TRANSIT OPERATING ASSISTANCE FOR FIXED ROUTE	OPS	Leon	\$ 13,914,336
SECTION 5307 CAPITAL FOR FIXED ROUTE	CAP	Leon	\$ 9,608,848
SECTION 5307 CAPITAL FOR FIXED ROUTE SECTION 5307 STARMETRO OPERATING - FIXED ROUTE	OPS	Leon	\$ 15,408,176
SECTION 5339 CAPITAL FOR FIXED ROUTE	CAP	Leon	\$ 2,090,020
SECTION 3339 CAPITAL FOR FIXED ROUTE SECTION 5310 CAPITAL- OPERATING FOR FIXED ROUTE	OPS	Leon	\$ 579,092
SERVICE DEVELOPMENT OPERATIONS AND CAPITAL	OPS/CAP	Leon	\$ 470,000
APALACHEE REGIONAL PLANNING COUNCIL COMMUTER ASSISTANCE Serves Capital Region	OPS	Leon	
WAKULLA COUNTY SENIOR CITIZEN TRANSIT NON-URBANIZED AREA 5311 TOTAL	OPS/CAP	Wakulla	\$ 2,710,000
			\$ 49,721,849
BRIDGE	CST	Gadsden	\$ 562.205
SR 8 (I-10) OVER FG&A R/R & LITTLE RIVER BRIDGE NOS.500097 & 500098 (Repair/Rehab)  CR 268 HIGH BRIDGE RD OVER LITTLE RIVER BRIDGE NO.500045 (Replace)		Gadsden	
` ' '	ENV/ROW/CST	Gadsden	
HANNA MILL POND ROAD OVER HANNA POND BRIDGE NO.504043 (Replace)	ENV/ROW/CST		\$ 13,849,829
SR 63 (US 27) OVER OCHLOCKONEE RIVER & RELIEF BR #500124 (Repair\Rehab)	CST	Gadsden	\$ 1,411,687
SR 8 (I-10) OVER LLOYD CREEK BRIDGE NO. 540019	CST	Jefferson	\$ 2,264,334
SR 10 (US 90) OVER WOLF CREEK BRIDGE NO. 540005	PE/CST	Jefferson	\$ 539,262
SPRINGHILL ROAD OVER MUNSON SLOUGH BRIDGE NO 550054	ENV/CST	Leon	\$ 7,168,472
SR 8 (I-10) OVER CR 146 MICCOSUKEE RD BRIDGE NO. 550069	PE/CST	Leon	\$ 5,672,022
SR 265 MAGNOLIA DR. OVER FG&A RR BRIDGE NO. 550011	CST	Leon	\$ 741,816
CR 372 SURF ROAD OVER OTTER CREEK RISE BRIDGE NO. 594049 (Replacement)	ENV/ROW/CST	Wakulla	\$ 8,391,051
TOTAL			\$ 59,422,187
ITS			
LEON COUNTY COMPUTER BASED ATMS IMPLEMENTATION/OPERATIONS ITS Communication System	OPS	Leon	\$ 2,500,000
COT FIBER UPGRADES ON CAPITAL CIR, ORANGE AVE, & SPRINGHILL RD Other ITS	CST	Leon	\$ 1,637,275
TOTAL			\$ 4,137,275
<sup>1</sup> FS - Feasibility Study PD&E - Project Development and Environmental ROW - Right-of-Way PE - Design ENV Environmental RRU - Railroad and Utilities CST - Construction			



July 1, 2024 through June 30, 2029

Florida Department of Transportation - District Three

GADSDEN COUNTY Fixed Capital Outlay

#### 448330-3 - MIDWAY OPERATIONS CENTER HVAC UNIT REPLACEMENT

Type of Work: FIXED CAPITAL OUTLAY

Phase	Funding Source	2025	2026	2027	2028	2029
Construction	State	\$313,000				
Total for Project 448330-3		\$313,000				

#### 449956-1 - MIDWAY OPERATIONS CENTER CONSTRUCT POLE BARN

Type of Work: FIXED CAPITAL OUTLAY

Phase	Funding Source	2025	2026	2027	2028	2029
Construction	State			\$90,000		
Total for Project 449956-1				\$90,000		

#### 451761-1 - GREENSBORO ENVIROMENTAL SITE RESTORATION

Type of Work: FIXED CAPITAL OUTLAY

Phase	Funding Source	2025	2026	2027	2028	2029
Construction	State	\$110,000	\$110,000	\$110,000	\$110,000	\$110,000
Total for Project 451761-1		\$110,000	\$110,000	\$110,000	\$110,000	\$110,000



July 1, 2024 through June 30, 2029

Florida Department of Transportation - District Three

#### **GADSDEN COUNTY**

Freight Logistics And Passenger Operations Program: Aviation

#### 446647-1 - QUINCY MUNICIPAL AIRPORT ENVIRON. DESIGN & CONSTRUCTION OF APRON AREA

Type of Work: AVIATION CAPACITY PROJECT

Phase	Funding Source	2025	2026	2027	2028	2029
Capital	State	\$800,000				
Total for Project 446647-1		\$800,000				

#### 448562-1 - QUINCY MUNICIPAL AIRPORT ENVIRONMENTAL/DESIGN OF T-HANGARS & TAXILANE

Type of Work: AVIATION REVENUE/OPERATIONAL

Phase	Funding Source	2025	2026	2027	2028	2029
Capital	State		\$550,000			
Total for Project 448562-1			\$550,000			

#### 449895-1 - QUINCY MUNICIPAL AIRPORT TAXIWAY REHABILITATION - CONSTRUCTION, CEI/RP

Type of Work: AVIATION PRESERVATION PROJECT

Phase	Funding Source	2025	2026	2027	2028	2029
Capital	State			\$700,000		
Total for Project 449895-1				\$700,000		



July 1, 2024 through June 30, 2029

Florida Department of Transportation - District Three

#### **GADSDEN COUNTY**

Freight Logistics And Passenger Operations Program: Transit

#### 422262-1 - BIG BEND TRANSIT COMMUTER ROUTE

Type of Work: COMMUTER TRANS. ASSISTANCE

Phase	Funding Source	2025	2026	2027	2028	2029
Operations	Local	\$10,000	\$10,000	\$10,000	\$10,000	\$15,554
	State	\$10,000	\$10,000	\$10,000	\$10,000	\$15,554
Total for Project 422262-1		\$20,000	\$20,000	\$20,000	\$20,000	\$31,108



July 1, 2024 through June 30, 2029

Florida Department of Transportation - District Three

GADSDEN COUNTY Highways

#### 218845-2 - SR 267 FROM LIBERTY COUNTY LINE TO S OF SR 8 (I-10)

Type of Work: RESURFACING

Phase	Funding Source	2025	2026	2027	2028	2029
Construction	State	\$8,687,280			,	
Total for Project 218845-2		\$8,687,280				

#### 407304-2 - SR 8 (I-10) OVER FG&A R/R & LITTLE RIVER BRIDGE NOS. 500097 & 500098

Type of Work: BRIDGE-REPAIR/REHABILITATION

Phase	Funding Source	2025	2026	2027	2028	2029
Construction	State	\$562,205				
Total for Project 407304-2		\$562,205				

#### 413425-2 - SR 10 (US 90) FROM W OF 4 LANE TO DUVAL STREET

Type of Work: RESURFACING

Phase	Funding Source	2025	2026	2027	2028	2029
Construction	Federal	\$11,129,770			-	
	Local	\$51,450				
	State	\$1,887,334				
Railroad & Utilities	State	\$20,000				
Total for Project 413425-2		\$13,088,554				

#### 413425-3 - SR 10 (US 90) FROM JACKSON COUNTY LINE TO BATES ST

Type of Work: RESURFACING

Phase	Funding Source	2025	2026	2027	2028	2029
Construction	Federal	\$1,161,673			,	
Railroad & Utilities	Local	\$100,000				
Construction	State	\$2,411,564				
Total for Project 413425-3		\$3,673,237				

#### 436741-1 - GADSDEN COUNTY TSMCA

Type of Work: TRAFFIC SIGNALS

Phase	Funding Source	2025	2026	2027	2028	2029
Operations	State	\$85,263	\$87,869	\$90,656		
Total for Project 436741-1		\$85,263	\$87,869	\$90,656		

FDOT

July 1, 2024 through June 30, 2029

Florida Department of Transportation - District Three

GADSDEN COUNTY						Highways
439383-1 - CR 268 HIGH BRIDG	SE RD OVER LITTLE RIVER BRID	OGE NO 500045				
Type of Work: BRIDGE REPLAC		OL NO. 300043				
Phase	Funding Source	2025	2026	2027	2028	2029
Construction	Federal		\$18,506,509			
Environmental	Federal		\$200,000			
Right of Way	Federal	\$115,000				
Total for Project 439383-1		\$115,000	\$18,706,509			
441188-1 - HANNA MILL POND Type of Work: BRIDGE REPLAC	ROAD OVER HANNA POND BR	IDGE NO. 504043				
Phase	Funding Source	2025	2026	2027	2028	2029
Construction	Federal			\$13,484,829		
Environmental	Federal			\$200,000		
Right of Way	Federal	\$165,000		· · · · · · · · · · · · · · · · · · ·		
Total for Project 441188-1		\$165,000		\$13,684,829		
<b>445663-1 - SR 10 (US 90) FROM</b> Type of Work: SIGNING/PAVEM	M W OF BYRD RD TO OPPORTUI	NITY LN				
Phase	Funding Source	2025	2026	2027	2028	2029
Construction	Federal		\$402,374			
Total for Project 445663-1			\$402,374			
<b>445898-2 - SR 8 (I-10) GADSDE</b> Type of Work: REST AREA	N COUNTY REST AREAS EB/WE	B CAPITAL IMPROV	EMENTS			
Phase	Funding Course	2025	2026	2027	2028	2029
Preliminary Engineering	Funding Source State	2025	2020	2021	2020	\$880,000
Total for Project 445898-2	State					\$880,000
10tal 101 1 10ject 443030-2						Ψ000,000
<b>446637-2 - CR 12 FAIRBANKS</b> Type of Work: RESURFACING	RD FROM CR 157 CONCORD RD	TO LEON CO LINE	- PHASE II			
	Funding Source	2025	2026	2027	2028	2029
Phase	r unung oouroo					
Phase Construction	State	\$1,867,495				
		\$1,867,495 <b>\$1,867,495</b>				
Construction Total for Project 446637-2		\$1,867,495				
Construction Total for Project 446637-2  450809-1 - SR 63 (US 27) FROM Type of Work: RESURFACING	State  # SR 159 TO CR 270 SHADY RES	\$1,867,495 ST RD	2026	2027	2028	2029
Construction Total for Project 446637-2  450809-1 - SR 63 (US 27) FROM	State	\$1,867,495	<b>2026</b> \$9,602,519	2027	2028	2029



July 1, 2024 through June 30, 2029

Florida Department of Transportation - District Three


GADSDEN COUNTY						Highways
<b>450812-1 - SR 10 (US 90) FROM</b> Type of Work: RESURFACING	DUVAL ST TO W OF QUINCY O	REEK				
Phase	Funding Source	2025	2026	2027	2028	2029
Construction	Federal			\$250,297		
	State			\$2,854,313		
Total for Project 450812-1				\$3,104,610		
<b>451030-1 - SR 63 (US 27) OVER</b> Type of Work: BRIDGE-REPAIR/F		IEF BR #500124, 25, 26,	27			
Phase	Funding Source	2025	2026	2027	2028	2029
Construction	State	\$1,411,687				-
Total for Project 451030-1		\$1,411,687				
Type of Work: WIDEN/RESURFAC	CE EXIST LANES			2027	2029	2020
Type of Work: WIDEN/RESURFAGE  Phase  Construction		LLIGAN RD TO CR 159 2025	2026 \$1,692,780 \$1,692,780	2027	2028	2029
Type of Work: WIDEN/RESURFACE  Phase Construction Total for Project 451773-1  451777-1 - CR 274 PROVIDENCE Type of Work: RESURFACING	Funding Source State  ERD FROM CR 65A JUNIPER C	2025 REEK RD TO SR 65 HO	2026 \$1,692,780 \$1,692,780 SFORD HWY	2027	2028	
Type of Work: WIDEN/RESURFACE  Phase Construction Total for Project 451773-1  451777-1 - CR 274 PROVIDENCE Type of Work: RESURFACING  Phase	Funding Source State	2025	2026 \$1,692,780 \$1,692,780			2029
451773-1 - CR 161A DOGTOWN Type of Work: WIDEN/RESURFACE Phase Construction Total for Project 451773-1  451777-1 - CR 274 PROVIDENCE Type of Work: RESURFACING Phase Construction Total for Project 451777-1	Funding Source State  ERD FROM CR 65A JUNIPER C	2025 REEK RD TO SR 65 HO	2026 \$1,692,780 \$1,692,780 PSFORD HWY			
Type of Work: WIDEN/RESURFACE  Phase Construction Total for Project 451773-1  451777-1 - CR 274 PROVIDENCE Type of Work: RESURFACING  Phase Construction Total for Project 451777-1  453120-1 - SR 8 (I-10) FROM WE Type of Work: RESURFACING  Phase Construction	Funding Source State  ERD FROM CR 65A JUNIPER C  Funding Source State  ST OF SR 267 TO WEST OF SR  Funding Source Federal	2025  REEK RD TO SR 65 HC  2025  R 10 (US 90)  2025	2026 \$1,692,780 \$1,692,780 PSFORD HWY 2026 \$2,732,527			
Type of Work: WIDEN/RESURFACE  Phase Construction Total for Project 451773-1  451777-1 - CR 274 PROVIDENCE Type of Work: RESURFACING  Phase Construction Total for Project 451777-1  453120-1 - SR 8 (I-10) FROM WE Type of Work: RESURFACING  Phase	Funding Source State  ERD FROM CR 65A JUNIPER C  Funding Source State  ST OF SR 267 TO WEST OF SR	2025  REEK RD TO SR 65 HC  2025	2026 \$1,692,780 \$1,692,780 PSFORD HWY 2026 \$2,732,527 \$2,732,527	2027	2028	2029



July 1, 2024 through June 30, 2029 Florida Department of Transportation - District Three

GADSDEN COUNTY						Maintenance
436741-1 - GADSDEN COUNTY TSMCA	A					
Type of Work: TRAFFIC SIGNALS						
Phase	Funding Source	2025	2026	2027	2028	2029
Bridge/Roadway/Contract Maintenance	State				\$94,265	\$100,200
Total for Project 436741-1					\$94,265	\$100,200
448330-2 - MIDWAY OPERATIONS CEI Type of Work: FIXED CAPITAL OUTLAY		RATOR COMPONEN	TS REPLACEMENT			
Phase	Funding Source	2025	2026	2027	2028	2029
Bridge/Roadway/Contract Maintenance	State	\$5,500	\$5,500	\$5,700	\$5,700	\$5,700
Total for Project 448330-2		\$5,500	\$5,500	\$5,700	\$5,700	\$5,700
Type of Work: FIXED CAPITAL OUTLAY						
Phase Bridge/Roadway/Contract Maintenance Total for Project 449957-1	Funding Source State	<b>2025</b> \$1,500 <b>\$1,500</b>	2026	<b>2027</b> \$4,000 <b>\$4,000</b>	2028	2029
Phase Bridge/Roadway/Contract Maintenance	Funding Source State  NTER PAINTING/CLEANING	\$1,500 <b>\$1,500</b>	2026	\$4,000	2028	2029
Phase Bridge/Roadway/Contract Maintenance Total for Project 449957-1  449958-1 - MIDWAY OPERATIONS CEI Type of Work: FIXED CAPITAL OUTLAY	Funding Source State  NTER PAINTING/CLEANING Funding Source	\$1,500 <b>\$1,500</b> G EXTERIOR	2026	\$4,000	2028	2029
Phase Bridge/Roadway/Contract Maintenance Total for Project 449957-1  449958-1 - MIDWAY OPERATIONS CEI Type of Work: FIXED CAPITAL OUTLAY Phase Bridge/Roadway/Contract Maintenance	Funding Source State  NTER PAINTING/CLEANING	\$1,500 \$1,500 G EXTERIOR 2025 \$2,500		\$4,000 <b>\$4,000</b>	<b>2028</b> \$5,000	
Phase Bridge/Roadway/Contract Maintenance Total for Project 449957-1  449958-1 - MIDWAY OPERATIONS CEI Type of Work: FIXED CAPITAL OUTLAY	Funding Source State  NTER PAINTING/CLEANING Funding Source	\$1,500 <b>\$1,500</b> G EXTERIOR		\$4,000 <b>\$4,000</b>	2028	
Phase Bridge/Roadway/Contract Maintenance Total for Project 449957-1  449958-1 - MIDWAY OPERATIONS CEI Type of Work: FIXED CAPITAL OUTLAY Phase Bridge/Roadway/Contract Maintenance	Funding Source State  NTER PAINTING/CLEANING Funding Source State  NTER ROOF REPAIRS	\$1,500 \$1,500 G EXTERIOR 2025 \$2,500		\$4,000 <b>\$4,000</b>	<b>2028</b> \$5,000	
Phase Bridge/Roadway/Contract Maintenance Total for Project 449957-1  449958-1 - MIDWAY OPERATIONS CEI Type of Work: FIXED CAPITAL OUTLAY  Phase Bridge/Roadway/Contract Maintenance Total for Project 449958-1  449960-1 - MIDWAY OPERATIONS CEI Type of Work: FIXED CAPITAL OUTLAY  Phase	Funding Source State  NTER PAINTING/CLEANING  Funding Source State  NTER ROOF REPAIRS  Funding Source	\$1,500 \$1,500 G EXTERIOR 2025 \$2,500		\$4,000 \$4,000 2027	<b>2028</b> \$5,000	
Phase Bridge/Roadway/Contract Maintenance Total for Project 449957-1  449958-1 - MIDWAY OPERATIONS CEI Type of Work: FIXED CAPITAL OUTLAY  Phase Bridge/Roadway/Contract Maintenance Total for Project 449958-1  449960-1 - MIDWAY OPERATIONS CEI Type of Work: FIXED CAPITAL OUTLAY	Funding Source State  NTER PAINTING/CLEANING Funding Source State  NTER ROOF REPAIRS	\$1,500 \$1,500 G EXTERIOR 2025 \$2,500 \$2,500	2026	\$4,000 \$4,000 2027	2028 \$5,000 \$5,000	2029





July 1, 2024 through June 30, 2029 Florida Department of Transportation - District Three

						Highways
409485-5 - SR 8 (I-10) OVER LL	OYD CREEK BRIDGE NO. 540019					
Type of Work: BRIDGE-REPAIR/						
Phase	Funding Source	2025	2026	2027	2028	2029
Construction	State			\$2,264,334		
Total for Project 409485-5				\$2,264,334		
<b>436745-1 - JEFFERSON COUN</b> Type of Work: TRAFFIC SIGNAL						
Phase	Funding Source	2025	2026	2027	2028	2029
Operations	State	\$8,480	\$8,705	\$8,952		
Total for Project 436745-1		\$8,480	\$8,705	\$8,952		
445749-2 - SR 10 (US 90) OVER Type of Work: BRIDGE-REPAIR/	R WOLF CREEK BRIDGE NO. 5400	05				
		2025				
Phase Construction	Funding Source State	2025	<b>2026</b> \$451,262	2027	2028	2029
Preliminary Engineering	State	\$88,000	<b>Φ451,262</b>			
Preliminary Engineering	State	\$00,000				
Total for Project 445749-2		\$88,000	\$451,262			
Total for Project 445749-2	GHWAY FROM STILL ROAD TO G ACE EXIST LANES		· ·			
Total for Project 445749-2  448613-2 - CR 149 BOSTON HIG  Type of Work: WIDEN/RESURFA	ACE EXIST LANES  Funding Source		E II 2026	2027	2028	2029
Total for Project 445749-2  448613-2 - CR 149 BOSTON HIC Type of Work: WIDEN/RESURFA  Phase Construction	ACE EXIST LANES	ILEY ROAD - PHASE	<b>2026</b> \$1,919,861	2027	2028	2029
Total for Project 445749-2  448613-2 - CR 149 BOSTON HIG  Type of Work: WIDEN/RESURFA	ACE EXIST LANES  Funding Source	ILEY ROAD - PHASE	E II 2026	2027	2028	2029
Total for Project 445749-2  448613-2 - CR 149 BOSTON HIG Type of Work: WIDEN/RESURFA  Phase Construction Total for Project 448613-2	ACE EXIST LANES  Funding Source	ILEY ROAD - PHASE	2026 \$1,919,861 \$1,919,861	2027	2028	2029
Total for Project 445749-2  448613-2 - CR 149 BOSTON HIG Type of Work: WIDEN/RESURFA  Phase Construction Total for Project 448613-2  450817-1 - SR 30 (US 98) FROM Type of Work: RESURFACING	ACE EXIST LANES  Funding Source  State	ILEY ROAD - PHASE	2026 \$1,919,861 \$1,919,861	2027	2028	
Total for Project 445749-2  448613-2 - CR 149 BOSTON HIG Type of Work: WIDEN/RESURFA  Phase Construction Total for Project 448613-2  450817-1 - SR 30 (US 98) FROM	Funding Source State  # WAKULLA COUNTY LINE TO TA  Funding Source Federal	ILEY ROAD - PHASE 2025 YLOR COUNTY LINE	2026 \$1,919,861 \$1,919,861 E 2026 \$5,640,827			
Total for Project 445749-2  448613-2 - CR 149 BOSTON HIG Type of Work: WIDEN/RESURFA  Phase Construction Total for Project 448613-2  450817-1 - SR 30 (US 98) FROM Type of Work: RESURFACING  Phase Construction	Funding Source State  # WAKULLA COUNTY LINE TO TA  Funding Source	ILEY ROAD - PHASE 2025 YLOR COUNTY LINE	2026 \$1,919,861 \$1,919,861 E 2026 \$5,640,827 \$1,049,068			
Total for Project 445749-2  448613-2 - CR 149 BOSTON HIG Type of Work: WIDEN/RESURFA  Phase Construction Total for Project 448613-2  450817-1 - SR 30 (US 98) FROM Type of Work: RESURFACING  Phase	Funding Source State  # WAKULLA COUNTY LINE TO TA  Funding Source Federal	ILEY ROAD - PHASE 2025 YLOR COUNTY LINE	2026 \$1,919,861 \$1,919,861 E 2026 \$5,640,827			
Total for Project 445749-2  448613-2 - CR 149 BOSTON HIG Type of Work: WIDEN/RESURFA  Phase Construction Total for Project 448613-2  450817-1 - SR 30 (US 98) FRON Type of Work: RESURFACING  Phase Construction  Total for Project 450817-1	Funding Source State  # WAKULLA COUNTY LINE TO TA  Funding Source Federal	2025  YLOR COUNTY LIN	2026 \$1,919,861 \$1,919,861 E 2026 \$5,640,827 \$1,049,068 \$6,689,895			
Total for Project 445749-2  448613-2 - CR 149 BOSTON HIGT Type of Work: WIDEN/RESURFA  Phase Construction Total for Project 448613-2  450817-1 - SR 30 (US 98) FRON Type of Work: RESURFACING  Phase Construction Total for Project 450817-1  451753-1 - CR 158A (OLD LLO) Type of Work: RESURFACING	Funding Source State  M WAKULLA COUNTY LINE TO TA  Funding Source  Federal State	2025  YLOR COUNTY LIN	2026 \$1,919,861 \$1,919,861 E 2026 \$5,640,827 \$1,049,068 \$6,689,895			2029
Total for Project 445749-2  448613-2 - CR 149 BOSTON HIGTON Type of Work: WIDEN/RESURFA  Phase Construction Total for Project 448613-2  450817-1 - SR 30 (US 98) FRON Type of Work: RESURFACING  Phase Construction  Total for Project 450817-1	Funding Source State  M WAKULLA COUNTY LINE TO TA  Funding Source Federal State  YD ROAD) FROM E OF LLOYD CR	2025  YLOR COUNTY LIN  2025  EEK ROAD TO I-10 (	2026 \$1,919,861 \$1,919,861 E 2026 \$5,640,827 \$1,049,068 \$6,689,895	2027	2028	2029



July 1, 2024 through June 30, 2029

Florida Department of Transportation - District Three

JEFFERSON COUNTY Highways

#### 452941-1 - SR 20 (US 27) FROM WEST OF CR 259 TO WEST OF SR 57 (US 19)

Type of Work: RESURFACING

Phase	Funding Source	2025	2026	2027	2028	2029
Construction	Federal			\$5,009,172		
	State			\$816,042		
Preliminary Engineering	State	\$800,000				
Total for Project 452941-1		\$800,000		\$5,825,214		

#### 453152-1 - SR 59 GAMBLE RD FROM SR 30 (US98) TO CR 259 TRAM RD

Type of Work: RESURFACING

Phase	Funding Source	2025	2026	2027	2028	2029
Construction	Federal			\$11,808,144		
	State			\$2,040,774		
Preliminary Engineering	State	\$1,750,000				
Total for Project 453152-1		\$1,750,000		\$13,848,918		



July 1, 2024 through June 30, 2029

Florida Department of Transportation - District Three


JEFFERSON COUNTY Maintenance

436745-1 - JEFFERSON COUNTY TSMCA

Type of Work: TRAFFIC SIGNALS

Phase	Funding Source	2025	2026	2027	2028	2029
Bridge/Roadway/Contract Maintenance	State				\$9,252	\$9,500
Total for Project 436745-1					\$9,252	\$9,500





July 1, 2024 through June 30, 2029 Florida Department of Transportation - District Three

LEON COUNTY		Fixed	Capital Outlay			
448266-2 - SPRINGHILL ROAD						
Type of Work: FIXED CAPITAL C	DUTLAY					
Phase	Funding Source	2025	2026	2027	2028	2029
Construction	State			\$48,000		
Total for Project 448266-2				\$48,000		
448269-1 - TALL HQ BURNS BL	_DG ELEVATOR SAFETY UPGRA	ADES - MECHANICA	L SYS REPLACE			
Type of Work: FIXED CAPITAL C	UTLAY					
Phase	Funding Source	2025	2026	2027	2028	2029
Construction	State	\$360,000				
Total for Project 448269-1		\$360,000				
	TIONS - GROUP AND SINGLE US	E RESTROOMS - PI	HASE II BURNS			
Type of Work: FIXED CAPITAL C	JUTLAY					
Phase	Funding Source	2025	2026	2027	2028	2029
Construction	State	\$192,000	\$2,190,000	\$2,300,000		
Total for Project 450288-1		\$192,000	\$2,190,000	\$2,300,000		
450289-2 - CO- LANDSCAPE AN Type of Work: FIXED CAPITAL C	ND HARDENING-MASTER CAMP DUTLAY	PUS PLAN				
Phase	Funding Source	2025	2026	2027	2028	2029
Construction	State			\$205,950	\$70,900	\$129,100
Total for Project 450289-2				\$205,950	\$70,900	\$129,100
<b>450290-1 - CO HEADQUARTER</b> Type of Work: FIXED CAPITAL C						
Phase	Funding Source	2025	2026	2027	2028	2029
Construction	State					\$82,500
Total for Project 450290-1						\$82,500
451212-1 - AC UNIT REPLACEN						
Type of Work: FIXED CAPITAL C	JUTLAY					
Phase	Funding Source	2025	2026	2027	2028	2029
Construction	State	\$77,000	\$85,000	\$94,000		
Total for Project 451212-1	State	\$77,000	\$85,000	\$94,000 <b>\$94,000</b>		



July 1, 2024 through June 30, 2029 Florida Department of Transportation - District Three

LEON COUNTY				Fixed	Capital Outlay	
<b>451213-1 - LED LIGHTING UP</b> Type of Work: FIXED CAPITAL						
Phase	Funding Source	2025	2026	2027	2028	2029
Construction	State	\$70,000				
Total for Project 451213-1		\$70,000				
<b>452092-1 - BUILDING AUTOM</b> , Type of Work: FIXED CAPITAL						
Phase	Funding Source	2025	2026	2027	2028	2029
Construction	State			\$420,000		
Total for Project 452092-1				\$420,000		
<b>452093-1 - CENTRAL UTILITY</b> Type of Work: FIXED CAPITAL						
Phase	Funding Source	2025	2026	2027	2028	2029
	State			\$850,000		
Construction Total for Project 452093-1	State			\$850,000		
Total for Project 452093-1	EN MAIN LOBBY, RE-DESIGN, AND	RENOVATE		\$850,000		
Total for Project 452093-1 452095-1 - SECURITY-HARDE	EN MAIN LOBBY, RE-DESIGN, AND	RENOVATE	2026	\$850,000 2027	2028	2029
Total for Project 452093-1  452095-1 - SECURITY-HARDE Type of Work: FIXED CAPITAL	EN MAIN LOBBY, RE-DESIGN, AND I		2026		<b>2028</b> \$1,350,000	2029
Total for Project 452093-1  452095-1 - SECURITY-HARDE Type of Work: FIXED CAPITAL  Phase	EN MAIN LOBBY, RE-DESIGN, AND I OUTLAY Funding Source		2026			2029
Total for Project 452093-1  452095-1 - SECURITY-HARDE Type of Work: FIXED CAPITAL  Phase Construction Total for Project 452095-1	EN MAIN LOBBY, RE-DESIGN, AND DOUTLAY  Funding Source State  EDESIGN AND REPLACEMENT PRO	2025	2026		\$1,350,000	2029
Total for Project 452093-1  452095-1 - SECURITY-HARDE Type of Work: FIXED CAPITAL  Phase Construction Total for Project 452095-1  452096-1 - WORKSTATION RE Type of Work: FIXED CAPITAL  Phase	EN MAIN LOBBY, RE-DESIGN, AND DESIGN OUTLAY  Funding Source State  EDESIGN AND REPLACEMENT PRODUTLAY  Funding Source	2025	2026	2027	\$1,350,000 <b>\$1,350,000</b>	2029
Total for Project 452093-1  452095-1 - SECURITY-HARDE Type of Work: FIXED CAPITAL  Phase Construction Total for Project 452095-1  452096-1 - WORKSTATION RE Type of Work: FIXED CAPITAL  Phase Construction	EN MAIN LOBBY, RE-DESIGN, AND DESIGN OUTLAY  Funding Source State  EDESIGN AND REPLACEMENT PRODUTLAY	2025 DJECT	<b>2026</b> \$400,000	<b>2027 2027</b> \$800,000	\$1,350,000 \$1,350,000 2028 \$800,000	<b>2029</b> \$800,000
Total for Project 452093-1  452095-1 - SECURITY-HARDE Type of Work: FIXED CAPITAL  Phase Construction Total for Project 452095-1  452096-1 - WORKSTATION RE Type of Work: FIXED CAPITAL  Phase	EN MAIN LOBBY, RE-DESIGN, AND DESIGN OUTLAY  Funding Source State  EDESIGN AND REPLACEMENT PRODUTLAY  Funding Source	2025 DJECT	2026	2027	\$1,350,000 <b>\$1,350,000</b>	<b>202</b> 9 \$800,000
Total for Project 452093-1  452095-1 - SECURITY-HARDE Type of Work: FIXED CAPITAL  Phase Construction Total for Project 452095-1  452096-1 - WORKSTATION RE Type of Work: FIXED CAPITAL  Phase Construction Total for Project 452096-1	Funding Source State  EDESIGN AND REPLACEMENT PRO OUTLAY  Funding Source  State  State  EDESIGN AND REPLACEMENT PRO OUTLAY  Funding Source  State	2025 DJECT 2025	<b>2026</b> \$400,000	<b>2027 2027</b> \$800,000	\$1,350,000 \$1,350,000 2028 \$800,000	<b>2029</b> \$800,000
Total for Project 452093-1  452095-1 - SECURITY-HARDE Type of Work: FIXED CAPITAL  Phase Construction Total for Project 452095-1  452096-1 - WORKSTATION RE Type of Work: FIXED CAPITAL  Phase Construction Total for Project 452096-1	Funding Source State  EDESIGN AND REPLACEMENT PRO OUTLAY  Funding Source  State  State  EDESIGN AND REPLACEMENT PRO OUTLAY  Funding Source  State	2025 DJECT 2025	<b>2026</b> \$400,000	<b>2027 2027</b> \$800,000	\$1,350,000 \$1,350,000 2028 \$800,000	<b>2029</b> \$800,000 <b>\$800,000</b>
Total for Project 452093-1  452095-1 - SECURITY-HARDE Type of Work: FIXED CAPITAL  Phase Construction Total for Project 452095-1  452096-1 - WORKSTATION RE Type of Work: FIXED CAPITAL  Phase Construction Total for Project 452096-1  452100-1 - TERL LAB ROOF R Type of Work: FIXED CAPITAL	Funding Source State  EDESIGN AND REPLACEMENT PRO OUTLAY  Funding Source State  State  EDESIGN AND REPLACEMENT PRO OUTLAY  Funding Source State  REPLACEMENT-SPRINGHILL ROAD OUTLAY	2025 DJECT 2025	2026 \$400,000 \$400,000	2027 \$800,000 \$800,000	\$1,350,000 \$1,350,000 2028 \$800,000 \$800,000	2029 \$800,000 \$800,000



July 1, 2024 through June 30, 2029

Florida Department of Transportation - District Three

#### **LEON COUNTY**

Freight Logistics And Passenger Operations Program: Aviation

#### 416010-7 - TALLAHASSEE REGIONAL AIRPORT ACCESS & ROADWAY REALIGNMENT PH II

Type of Work: AVIATION PRESERVATION PROJECT

Phase	Funding Source	2025	2026	2027	2028	2029
Capital	Local				\$2,000,000	
	State				\$2,000,000	
Total for Project 416010-7					\$4,000,000	

#### 444974-2 - TALLAHASSEE INTERNATIONAL AIRPORT PASSENGER PROCESSING FACILITY

Type of Work: AVIATION PRESERVATION PROJECT

Phase	Funding Source	2025	2026	2027	2028	2029
Capital	Local					\$2,092,536
	State					\$2,092,536
Total for Project 444974-2						\$4,185,072

#### 446640-1 - TALLAHASSEE INTERNATIONAL AIRPORT TERMINAL LANDSIDE RESTROOM RENOV

Type of Work: AVIATION PRESERVATION PROJECT

Phase	Funding Source	2025	2026	2027	2028	2029
Capital	Local	\$750,000			-	
	State	\$750,000				
Total for Project 446640-1		\$1,500,000				

#### 446641-1 - TALLAHASSEE INTERNATION AIRPORT TERMINAL ELEVATOR & AIR HANDLER

Type of Work: AVIATION PRESERVATION PROJECT

Phase	Funding Source	2025	2026	2027	2028	2029
Capital	Local	\$900,000				
	State	\$900,000				
Total for Project 446641-1		\$1,800,000				

#### 448565-1 - TALLAHASSEE INTERNATIONAL AIRPORT DESIGN VARIOUS COMPONENTS & LIGHTING

Type of Work: AVIATION PRESERVATION PROJECT

Phase	Funding Source	2025	2026	2027	2028	2029
Capital	Federal	-	\$3,150,000			
	Local		\$175,000			
	State		\$175,000			
Total for Project 448565-1			\$3,500,000			

FDOT

July 1, 2024 through June 30, 2029

Florida Department of Transportation - District Three

#### **LEON COUNTY**

Freight Logistics And Passenger Operations Program: Aviation

#### 448580-1 - TALLAHASSEE INTERNATIONAL AIRPORT CONSTRUCT PARKING LOT REHAB/UPGRADES

Type of Work: AVIATION PRESERVATION PROJECT

Phase	Funding Source	2025	2026	2027	2028	2029
Capital	Local		\$750,000			
	State		\$750,000			
Total for Project 448580-1			\$1,500,000			

#### 448580-2 - TALLAHASSEE INTERNATIONAL AIRPORT CONSTRUCT AIRFIELD/LIGHTING IMPROVS

Type of Work: AVIATION PRESERVATION PROJECT

Phase	Funding Source	2025	2026	2027	2028	2029
Capital	Local		\$550,000			
	State		\$550,000			
Total for Project 448580-2			\$1,100,000			

#### 450038-1 - TALLAHASSEE INTERNATIONAL AIRPORT AIR CARRIER APRON IMPROVEMENTS

Type of Work: AVIATION PRESERVATION PROJECT

Phase	Funding Source	2025	2026	2027	2028	2029
Capital	Local			\$550,000	'	
	State			\$550,000		
Total for Project 450038-1				\$1,100,000		

July 1, 2024 through June 30, 2029

Florida Department of Transportation - District Three

#### **LEON COUNTY**

Freight Logistics And Passenger Operations Program: Transit

#### 420311-1 - BIG BEND TRANSIT COMMUTER ASSISTANCE

Type of Work: COMMUTER TRANS. ASSISTANCE

Phase	Funding Source	2025	2026	2027	2028	2029
Operations	State	\$40,000	\$40,000	\$40,000	\$40,000	\$44,554
Total for Project 420311-1		\$40,000	\$40,000	\$40,000	\$40,000	\$44,554

#### 421364-3 - CITY OF TALLAHASSEE TRANSIT NON-URBANIZED AREA 5311

Type of Work: OPERATING/ADMIN. ASSISTANCE

Phase	Funding Source	2025	2026	2027	2028	2029
Operations	Federal	\$305,000	\$315,000	\$320,000	\$344,999	\$363,063
	Local	\$305,000	\$315,000	\$320,000	\$344,999	\$363,063
Total for Project 421364-3		\$610,000	\$630,000	\$640,000	\$689,998	\$726,126

#### 422250-1 - CITY OF TALLAHASSEE TRANSIT OPERATING ASSISTANCE

Type of Work: OPERATING FOR FIXED ROUTE

Phase	Funding Source	2025	2026	2027	2028	2029
Operations	Local	\$1,310,553	\$1,349,870	\$1,390,366	\$1,432,076	\$1,474,303
	State	\$1,310,553	\$1,349,870	\$1,390,366	\$1,432,076	\$1,474,303
Total for Project 422250-1		\$2,621,106	\$2,699,740	\$2,780,732	\$2,864,152	\$2,948,606

#### 422251-2 - CITY OF TALLAHASSEE STARMETRO CAPITAL SECTION 5307

Type of Work: CAPITAL FOR FIXED ROUTE

Phase	Funding Source	2025	2026	2027	2028	2029
Capital	Federal	\$1,921,770	\$1,921,770	\$1,921,770	\$1,921,770	
	Local	\$480,442	\$480,442	\$480,442	\$480,442	
Total for Project 422251-2		\$2,402,212	\$2,402,212	\$2,402,212	\$2,402,212	

#### 422251-3 - CITY OF TALLAHASSEE STARMETRO OP. FIXED ROUTE 5307

Type of Work: OPERATING FOR FIXED ROUTE

Phase	Funding Source	2025	2026	2027	2028	2029
Operations	Federal	\$1,926,022	\$1,926,022	\$1,926,022	\$1,926,022	
	Local	\$1,926,022	\$1,926,022	\$1,926,022	\$1,926,022	
Total for Project 422251-3		\$3,852,044	\$3,852,044	\$3,852,044	\$3,852,044	
•		. , ,	. , ,		. , ,	

July 1, 2024 through June 30, 2029

Florida Department of Transportation - District Three

#### **LEON COUNTY**

Freight Logistics And Passenger Operations Program: Transit

#### 425269-9 - CITY OF TALLAHASSEE STARMETRO SECTION 5339 CAPITAL

Type of Work: CAPITAL FOR FIXED ROUTE

Phase	Funding Source	2025	2026	2027	2028	2029
Capital	Federal		\$418,004	\$836,008	\$418,004	
	Local		\$104,501	\$209,002	\$104,501	
Total for Project 425269-9			\$522,505	\$1,045,010	\$522,505	
•			. ,	. , , ,	. ,	

#### 433685-1 - CITY OF TALLAHASSEE STARMETRO CAPITAL-OPERATING 5310

Type of Work: CAPITAL FOR FIXED ROUTE

Phase	Funding Source	2025	2026	2027	2028	2029
Capital	Federal	\$115,818	\$115,818	\$115,818	\$115,818	
	Local	\$28,955	\$28,955	\$28,955	\$28,955	
Total for Project 433685-1		\$144,773	\$144,773	\$144,773	\$144,773	

#### 446994-1 - APALACHEE REGIONAL PLANNING COUNCIL COMMUTER ASSISTANCE

Type of Work: COMMUTER TRANS. ASSISTANCE

Phase	Funding Source	2025	2026	2027	2028	2029
Operations	State	\$247,417	\$258,679	\$272,014	\$275,927	\$279,554
Total for Project 446994-1		\$247,417	\$258,679	\$272,014	\$275,927	\$279,554

#### 453996-1 - CITY OF TALLAHASSEE STARMETRO - SERVICE DEVELOPMENT

Type of Work: CAPITAL FOR FIXED ROUTE

Phase	Funding Source	2025	2026	2027	2028	2029
Operations	Local	\$235,000				
	State	\$235,000				
Total for Project 453996-1		\$470,000				

July 1, 2024 through June 30, 2029

Florida Department of Transportation - District Three

LEON COUNTY Highways

#### 000154-3 - ORCHARD POND TOLL FACILITY INSURANCE

Type of Work: TOLL PLAZA

Phase	Funding Source	2025	2026	2027	2028	2029
Operations	State	\$3,000	\$3,000	\$3,000	\$3,000	\$3,000
Total for Project 000154-3		\$3,000	\$3,000	\$3,000	\$3,000	\$3,000

#### 219484-2 - SR 61 (US 319) CRAWFORDVILLE RD FR S OF SR 61 SB TO ARDEN RD

Type of Work: RESURFACING

Phase	Funding Source	2025	2026	2027	2028	2029
Construction	Federal		\$7,002,346			
Railroad & Utilities	Federal		\$40,100			
Construction	Local		\$291,500			
	State		\$89,583			
Total for Project 219484-2			\$7,423,529			

#### 219485-2 - SR 366 PENSACOLA ST FROM RAILROAD OVERPASS TO SR 366 STADIUM DR

Type of Work: RESURFACING

Phase	Funding Source	2025	2026	2027	2028	2029
Construction	Federal	\$7,140,733				
Railroad & Utilities	Local	\$5,000,000				
Construction	State	\$946,445				
Railroad & Utilities	State	\$175,000				
Total for Project 219485-2		\$13,262,178				

#### 219668-2 - SR 61 THOMASVILLE HWY FR N OF SR 63 (US 27) MONROE ST TO N OF 9TH AVE

Type of Work: RESURFACING

Phase	Funding Source	2025	2026	2027	2028	2029
Construction	Local	\$58,110			-	
Railroad & Utilities	Local	\$4,000,000				
Construction	State	\$1,876,362				
Railroad & Utilities	State	\$50,000				
Total for Project 219668-2		\$5,984,472				

#### 219722-5 - SR 263 CAP CIR NW FROM S OF SR 10 (US 90) TENN ST TO N OF SR 8 (I-10)

Type of Work: RESURFACING

Phase	Funding Source	2025	2026	2027	2028	2029
Construction	Federal	\$3,216,681				
	Local	\$116,219				
	State	\$2,742,861				
Total for Project 219722-5		\$6,075,761				

FDOT

July 1, 2024 through June 30, 2029

Florida Department of Transportation - District Three

LEON COUNTY Highways

#### 219749-2 - SR 263 CAPITAL CIR FROM SR 61 CRAWFORDVILLE TO CR 2203 SPRINGHILL RD

Type of Work: ADD LANES & RECONSTRUCT

Phase	Funding Source	2025	2026	2027	2028	2029
Construction	Local		\$3,881,826			
	State		\$70,998,889			
Environmental	State		\$70,110			
Railroad & Utilities	State		\$25,100,000			
Right of Way	State	\$1,345,436				
Total for Project 219749-2		\$1,345,436	\$100,050,825			

#### 219785-2 - LEON COUNTY COMPUTER BASED ATMS IMPLEMENTATION/OPERATIONS

Type of Work: ITS COMMUNICATION SYSTEM

Phase	Funding Source	2025	2026	2027	2028	2029
Operations	State	\$500,000	\$500,000	\$500,000	\$500,000	\$500,000
Total for Project 219785-2		\$500,000	\$500,000	\$500,000	\$500,000	\$500,000

#### 219881-1 - SR 369 (US 319) FROM L. L. WALLACE ROAD TO S SR 61 INTERSECTION

Type of Work: RIGHT OF WAY - FUTURE CAPACITY

Phase	Funding Source	2025	2026	2027	2028	2029
Right of Way	State			\$500,003		
Total for Project 219881-1				\$500,003		

#### 219881-5 - SR 369 (US 319) FROM S OF WAKULLA CO LINE TO S OF L.L. WALLACE ROAD

Type of Work: ADD LANES & RECONSTRUCT

Phase	Funding Source	2025	2026	2027	2028	2029
Right of Way	Federal		\$3,749,000	\$1,527,800		
	State		\$150,000			
Total for Project 219881-5			\$3,899,000	\$1,527,800		

#### 222589-6 - SR 8 (I-10) FROM W OF OLD BAINBRIDGE RD TO W OF OLSON RD

Type of Work: RESURFACING

Phase	Funding Source	2025	2026	2027	2028	2029
Construction	Federal	,	\$26,295,845			
Total for Project 222589-6			\$26,295,845			

July 1, 2024 through June 30, 2029

Florida Department of Transportation - District Three

LEON COUNTY Highways

#### 403942-3 - SR 10 (US 90) TENN ST FR SR 61 (US 27) MONROE ST TO SR 265 MAGNOLIA DR

Type of Work: RESURFACING

Phase	Funding Source	2025	2026	2027	2028	2029
Construction	Federal	\$3,751,058				
	Local	\$102,900				
Railroad & Utilities	Local	\$5,000,000				
Construction	State	\$75,040				
Railroad & Utilities	State	\$100,000				
Total for Project 403942-3		\$9,028,998				

#### 417643-2 - SR 8 (I-10) FROM W OF OLSON RD TO E OF SR 10 (US 90) MAHAN DRIVE

Type of Work: RESURFACING

Phase	Funding Source	2025	2026	2027	2028	2029
Construction	Federal	\$16,077,483				
Total for Project 417643-2		\$16,077,483				

#### 421635-4 - SR 61 S MONROE ST FROM PERKINS ST TO N OF JEFFERSON ST

Type of Work: RESURFACING

Phase	Funding Source	2025	2026	2027	2028	2029
Construction	Federal	\$2,061,766				
	Local	\$360,150				
Railroad & Utilities	Local	\$5,659,500				
Construction	State	\$301,656				
Railroad & Utilities	State	\$195,000				
Total for Project 421635-4		\$8,578,072				

#### 436746-1 - LEON COUNTY TSMCA

Type of Work: TRAFFIC SIGNALS

Phase	Funding Source	2025	2026	2027	2028	2029
Operations	State	\$1,183,248	\$1,218,745	\$1,257,745		
Total for Project 436746-1		\$1,183,248	\$1,218,745	\$1,257,745		

#### 440655-2 - CR 0361 OLD BAINBRIDGE RD @ SR 263 CAPITAL CIRCLE

Type of Work: MISCELLANEOUS CONSTRUCTION

Phase	Funding Source	2025	2026	2027	2028	2029
Construction	Local		\$431,086			
	State		\$431,086			
Total for Project 440655-2			\$862,172			

FDOT

July 1, 2024 through June 30, 2029

Florida Department of Transportation - District Three

LEON COUNTY	Highways

#### 444999-1 - NORTHEAST GATEWAY - WELAUNEE BLVD PH I

Type of Work: NEW ROAD CONSTRUCTION

Phase	Funding Source	2025	2026	2027	2028	2029
Construction	Local	\$47,000,000				
	State	\$2,500,000				
Total for Project 444999-1		\$49,500,000				

#### 445053-1 - SR 63 (US 27) MONROE ST FROM LAKESHORE DRIVE TO JOHN KNOX RD

Type of Work: SIDEWALK

Phase	Funding Source	2025	2026	2027	2028	2029
Construction	Federal	\$5,048,945			-	
	Local	\$25,725				
	State	\$165,145				
Total for Project 445053-1		\$5,239,815				

#### 445605-1 - SR 10 (US 90) W TENNESSEE ST FROM CALIARK ST TO W BREVARD ST

Type of Work: SAFETY PROJECT

Phase	Funding Source	2025	2026	2027	2028	2029
Construction	Federal		\$876,346			
Preliminary Engineering	Federal	\$191,693				
Total for Project 445605-1		\$191,693	\$876,346			

#### 446433-7 - TALLAHASSEE FIBER UPGRADES ON CAPITAL CIR, ORANGE AVE, & SPRINGHILL RD

Type of Work: OTHER ITS

Phase	Funding Source	2025	2026	2027	2028	2029
Construction	State	\$1,622,275				
Railroad & Utilities	State	\$15,000				
Total for Project 446433-7		\$1,637,275				

#### 448152-1 - SABAL PALMS ELEMENTARY SAFE ROUTES / SIDEWALKS

Type of Work: SIDEWALK

Phase	Funding Source	2025	2026	2027	2028	2029
Construction	Federal		\$510,219			
Total for Project 448152-1			\$510,219			

#### 449079-1 - SPRINGHILL ROAD OVER MUNSON SLOUGH BRIDGE NO 550054

Type of Work: BRIDGE REPLACEMENT

Phase	Funding Source	2025	2026	2027	2028	2029
Construction	Federal			\$2,950,608		
Environmental	Federal			\$50,000		
Construction	Local			\$4,167,864		
Total for Project 449079-1				\$7,168,472		



July 1, 2024 through June 30, 2029

Florida Department of Transportation - District Three

LEON COUNTY Highways

#### 449172-1 - SR 366 STADIUM DRIVE FROM PENSACOLA ST TO GAINES ST

Type of Work: RESURFACING

Phase	Funding Source	2025	2026	2027	2028	2029
Construction	Federal	\$1,816,548				
	Local	\$102,900				
	State	\$767,611				
Railroad & Utilities	State	\$100,000				
Total for Project 449172-1		\$2,787,059				

#### 449703-1 - WOODVILLE PREK-8 CANYON CREEK SIDEWALK

Type of Work: SIDEWALK

Phase	Funding Source	2025	2026	2027	2028	2029
Construction	Federal			\$201,673		
Preliminary Engineering	Federal	\$86,997				
Total for Project 449703-1		\$86,997		\$201,673		

#### 450811-1 - SR 61 / 363 (CRAWFORDVILLE HWY/ADAMS ST) FROM ARDEN RD TO GAINES ST

Type of Work: RESURFACING

Phase	Funding Source	2025	2026	2027	2028	2029
Construction	Federal		\$8,804,833			
	Local		\$212,000			
	State		\$1,357,761			
Railroad & Utilities	State		\$23,000			
Total for Project 450811-1			\$10,397,594			

## 451044-1 - SR 10 (US 90) FROM PEDRICK ROAD TO JEFFERSON COUNTY LINE

Type of Work: BIKE PATH/TRAIL

Phase	Funding Source	2025	2026	2027	2028	2029
Preliminary Engineering	State					\$11,501,000
Total for Project 451044-1						\$11,501,000

#### 451226-1 - CALLEN STREET FROM WALCOTT STREET TO POTTSDAMER STREET

Type of Work: SIDEWALK

Funding Source	2025	2026	2027	2028	2029
Federal			-	\$576,938	
Federal		\$100,646			
		\$100,646		\$576,938	
		Federal		Federal \$100,646	Federal \$100,646

FDOT

July 1, 2024 through June 30, 2029

Florida Department of Transportation - District Three

LEON COUNTY	Highways
-------------	----------

#### 451227-1 - TALLAHASSEE SRTS - LAKEWOOD DR, SKYLARK AVE & FALCON DR

Type of Work: SIDEWALK

Phase	Funding Source	2025	2026	2027	2028	2029
Construction	Federal				\$455,389	
Preliminary Engineering	Federal	\$79,442				
Total for Project 451227-1		\$79,442			\$455,389	

#### 452335-1 - SR 8 (I-10) LEON COUNTY REST AREA TRUCK PARKING AVAILABILITY

Type of Work: REST AREA

Phase	Funding Source	2025	2026	2027	2028	2029
Preliminary Engineering	Federal	\$2,000,000			,	
Total for Project 452335-1		\$2,000,000				

#### 452687-1 - SR 8 (I-10) OVER CR 146 MICCOSUKEE RD BRIDGE NO. 550069

Type of Work: BRIDGE-REPAIR/REHABILITATION

Phase	Funding Source	2025	2026	2027	2028	2029
Construction	State			\$5,562,022	,	
Preliminary Engineering	State	\$110,000				
Total for Project 452687-1		\$110,000		\$5,562,022		

#### 452934-1 - SR 10 (US 90/MAHAN DR) FROM CR 0353 (DEMPSEY MAYO ROAD) TO APEX DRIVE

Type of Work: RESURFACING

Phase	Funding Source	2025	2026	2027	2028	2029
Construction	Federal	'		\$7,069,543		
	State			\$1,273,940		
Preliminary Engineering	State	\$1,250,000				
Total for Project 452934-1		\$1,250,000		\$8,343,483		

## 452938-1 - SR 61 (THOMASVILLE HWY) FROM NORTH OF 9TH AVE TO NORTH LIVE OAK DRIVE

Type of Work: RESURFACING

Phase	Funding Source	2025	2026	2027	2028	2029
Construction	Federal			\$180,749		
	State			\$12,366,545		
Preliminary Engineering	State	\$1,600,000				
Total for Project 452938-1		\$1,600,000		\$12,547,294		
10141101110]001402000-1		Ψ1,000,000		Ψ12,041,204		



July 1, 2024 through June 30, 2029

Florida Department of Transportation - District Three

	ROE ST) FROM SR 263 (CAPITAL	CIRCLE) TO JOHN KI	IOX ROAD			
Type of Work: RESURFACING						
Phase	Funding Source	2025	2026	2027	2028	202
Construction	Federal			\$16,465,642		
	State			\$2,698,878		
Preliminary Engineering	State	\$1,900,000				
Total for Project 452939-1		\$1,900,000		\$19,164,520		
<b>452940-1 - SR 61 (US 319) FRO</b> Type of Work: RESURFACING	M TIMBERWOLF CROSSING TO	GEORGIA STATE LIN	E			
Phase	Funding Source	2025	2026	2027	2028	202
Construction	Federal	2025	2020	\$14,017,933	2020	202
Construction	State			\$2,642,954		
	Otato			. , ,		
Total for Project 452940-1				\$16.660.887		
452946-1 - SR 261 (US 319) C.C Type of Work: RESURFACING	C. FROM CENTERVILLE RD TO S			\$16,660,887	2028	202
452946-1 - SR 261 (US 319) C.C Type of Work: RESURFACING Phase Construction	Funding Source Federal State	R 61 THOMASVILLE R 2025	<b>2026</b> \$6,016,603 \$2,033,546	\$16,660,887 2027	2028	202
Type of Work: RESURFACING  Phase  Construction  Total for Project 452946-1	Funding Source Federal	2025	<b>2026</b> \$6,016,603		2028	202
452946-1 - SR 261 (US 319) C.C Type of Work: RESURFACING  Phase Construction  Total for Project 452946-1	Funding Source Federal State  DR. OVER FG&A RR BRIDGE NO	2025	<b>2026</b> \$6,016,603 \$2,033,546		2028	202
452946-1 - SR 261 (US 319) C.C Type of Work: RESURFACING  Phase Construction  Total for Project 452946-1  453072-1 - SR 265 MAGNOLIA Type of Work: BRIDGE-REPAIR.	Funding Source Federal State  DR. OVER FG&A RR BRIDGE NO	2025	<b>2026</b> \$6,016,603 \$2,033,546		2028	202
452946-1 - SR 261 (US 319) C.C Type of Work: RESURFACING  Phase Construction  Total for Project 452946-1  453072-1 - SR 265 MAGNOLIA Type of Work: BRIDGE-REPAIR.	Funding Source Federal State  DR. OVER FG&A RR BRIDGE NO //REHABILITATION	. 550011	2026 \$6,016,603 \$2,033,546 \$8,050,149	2027		
452946-1 - SR 261 (US 319) C.C Type of Work: RESURFACING  Phase Construction  Total for Project 452946-1  453072-1 - SR 265 MAGNOLIA Type of Work: BRIDGE-REPAIR.  Phase Construction	Funding Source Federal State  DR. OVER FG&A RR BRIDGE NO (REHABILITATION  Funding Source	. 550011 2025	2026 \$6,016,603 \$2,033,546 \$8,050,149	2027		
452946-1 - SR 261 (US 319) C.C Type of Work: RESURFACING  Phase Construction  Total for Project 452946-1  453072-1 - SR 265 MAGNOLIA Type of Work: BRIDGE-REPAIR:  Phase Construction Total for Project 453072-1	Funding Source Federal State  DR. OVER FG&A RR BRIDGE NO (REHABILITATION  Funding Source	2025 2025 5741,816 \$741,816	2026 \$6,016,603 \$2,033,546 \$8,050,149	2027		
452946-1 - SR 261 (US 319) C.C Type of Work: RESURFACING  Phase Construction  Total for Project 452946-1  453072-1 - SR 265 MAGNOLIA Type of Work: BRIDGE-REPAIR  Phase Construction Total for Project 453072-1  453096-1 - SR 263 (US 319) C.C Type of Work: RESURFACING  Phase	Funding Source  Federal State  DR. OVER FG&A RR BRIDGE NO //REHABILITATION  Funding Source State  C. SW FROM SR 363 (US 27) WOO  Funding Source	2025 2025 5741,816 \$741,816	2026 \$6,016,603 \$2,033,546 \$8,050,149	2027		
452946-1 - SR 261 (US 319) C.C Type of Work: RESURFACING  Phase Construction  Total for Project 452946-1  453072-1 - SR 265 MAGNOLIA Type of Work: BRIDGE-REPAIR  Phase Construction Total for Project 453072-1  453096-1 - SR 263 (US 319) C.C Type of Work: RESURFACING  Phase Construction	Funding Source  Federal State  DR. OVER FG&A RR BRIDGE NO //REHABILITATION  Funding Source State  C. SW FROM SR 363 (US 27) WOO  Funding Source State	2025 2025 \$741,816 \$741,816 DDVILLE TO E OF SR	2026 \$6,016,603 \$2,033,546 \$8,050,149 2026	2027	2028	202
452946-1 - SR 261 (US 319) C.C Type of Work: RESURFACING  Phase Construction  Total for Project 452946-1  453072-1 - SR 265 MAGNOLIA Type of Work: BRIDGE-REPAIR  Phase Construction Total for Project 453072-1  453096-1 - SR 263 (US 319) C.C Type of Work: RESURFACING  Phase	Funding Source  Federal State  DR. OVER FG&A RR BRIDGE NO //REHABILITATION  Funding Source State  C. SW FROM SR 363 (US 27) WOO  Funding Source	2025 5. 550011 2025 \$741,816 \$741,816	2026 \$6,016,603 \$2,033,546 \$8,050,149 2026	2027	2028	202



2029

Phase

Construction

Type of Work: SIDEWALK

Total for Project 453141-1

2025

\$2,919,120

\$2,919,120

2026

**Funding Source** 

Federal

2028

2027

July 1, 2024 through June 30, 2029

Florida Department of Transportation - District Three

LEON COUNTY Highways

## 453817-1 - CR 2196 OLD ST AUGUSTINE RD FROM LAFAYETTE ST TO PAUL RUSSELL RD

Type of Work: SIDEWALK

Phase	Funding Source	2025	2026	2027	2028	2029
Construction	Federal		\$1,417,087			
Total for Project 453817-1			\$1,417,087			

#### 453829-1 - CR 0346 (VELDA DAIRY RD/OX BOTTOM RD) INTERSECTION REALIGNMENT

Type of Work: INTERSECTION IMPROVEMENT

Phase	Funding Source	2025	2026	2027	2028	2029
Construction	Federal	\$1,500,000				
Total for Project 453829-1		\$1,500,000				



July 1, 2024 through June 30, 2029 Florida Department of Transportation - District Three

LEON COUNTY						Maintenance
436746-1 - LEON COUNTY TSMCA						
Type of Work: TRAFFIC SIGNALS						
Phase	Funding Source	2025	2026	2027	2028	2029
Bridge/Roadway/Contract Maintenance	State				\$1,815,146	\$2,000,000
Total for Project 436746-1					\$1,815,146	\$2,000,000
451212-1 - AC UNIT REPLACEMENT -	CREDIT UNION					
Type of Work: FIXED CAPITAL OUTLAY	,					
Phase	Funding Source	2025	2026	2027	2028	2029
Bridge/Roadway/Contract Maintenance	State	\$12,000	\$29,000			
Total for Project 451212-1		\$12,000	\$29,000			

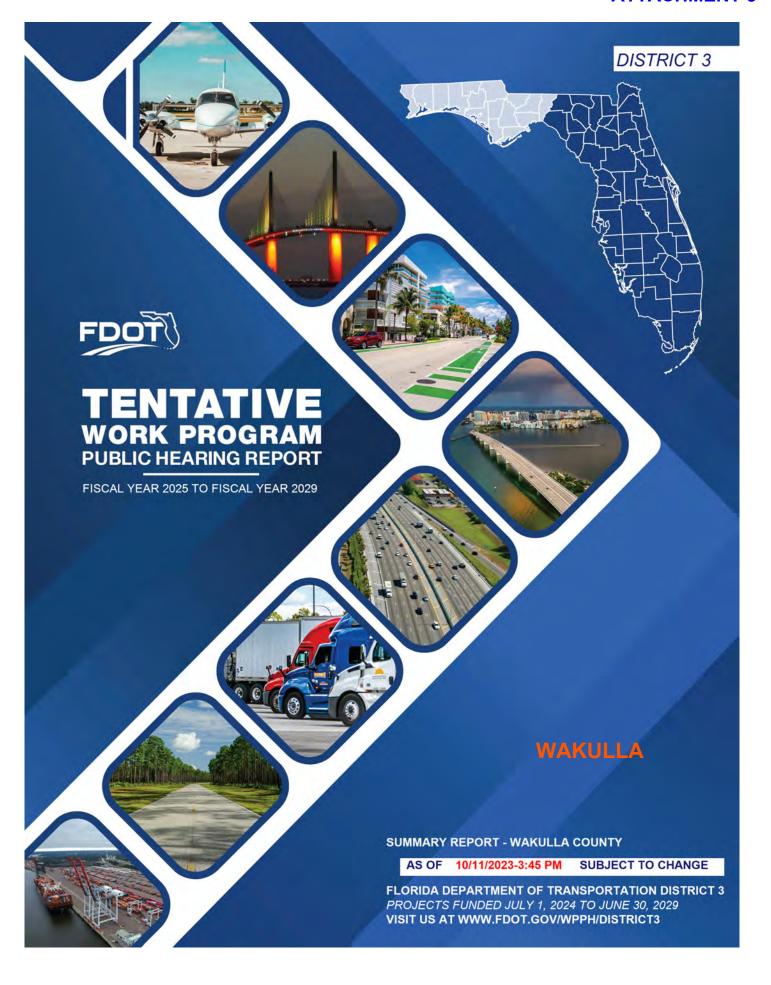
**LEON COUNTY** 

July 1, 2024 through June 30, 2029 Florida Department of Transportation - District Three

439323-5 - CAPITAL REG	GION TPA (TALLAHASSEE) FY 2024/202	5-2025/2026 UPWP				
Type of Work: TRANSPOF	RTATION PLANNING					
Phase	Funding Source	2025	2026	2027	2028	202
Planning	Federal	\$787,487	\$795,479			
Total for Project 439323-	5	\$787,487	\$795,479			
	SION TPA (TALLAHASSEE) FY 2026/202	7-2027/2028 UPWP				
Type of Work: TRANSPOF						
Phase	Funding Source	2025	2026	2027	2028	202
Planning	Federal			\$795,479	\$795,479	
Total for Project 439323-	<u> </u>			\$795,479	\$795,479	
	GION TPA (TALLAHASSEE) FY 2027/202	8-2028/2029 UPWP				
Type of Work: TRANSPOF	RTATION PLANNING					
Phase	Funding Source	2025	2026	2027	2028	202
Planning	Federal					\$795,47
Total for Project 439323-	7					\$795,479
<b>439339-5 - MPO ADVISOI</b> Type of Work: TRANSPOF	RY COMMITTEE STAFF FY 2024/2025-2 RTATION PLANNING		2020	2027	2020	
<b>439339-5 - MPO ADVISOI</b> Type of Work: TRANSPOF	RY COMMITTEE STAFF FY 2024/2025-2 RTATION PLANNING Funding Source	2025	2026	2027	2028	
439339-5 - MPO ADVISOI	RY COMMITTEE STAFF FY 2024/2025-2 RTATION PLANNING Funding Source Federal		<b>2026</b> \$800,000 <b>\$800,000</b>	2027	2028	\$795,479 2029
439339-5 - MPO ADVISOI Type of Work: TRANSPOF Phase Planning	RY COMMITTEE STAFF FY 2024/2025-2 RTATION PLANNING Funding Source Federal	<b>2025</b> \$800,000	\$800,000	2027	2028	
439339-5 - MPO ADVISOI Type of Work: TRANSPOF Phase Planning Total for Project 439339-	RY COMMITTEE STAFF FY 2024/2025-2 RTATION PLANNING  Funding Source Federal 5  RY COMMITTEE STAFF FY 2026/2027-2	<b>2025</b> \$800,000 <b>\$800,000</b>	\$800,000	2027	2028	
439339-5 - MPO ADVISOI Type of Work: TRANSPOF Phase Planning Total for Project 439339-	RY COMMITTEE STAFF FY 2024/2025-2 RTATION PLANNING  Funding Source Federal 5  RY COMMITTEE STAFF FY 2026/2027-2	<b>2025</b> \$800,000 <b>\$800,000</b>	\$800,000	2027	2028	202
439339-5 - MPO ADVISOI Type of Work: TRANSPOF Phase Planning Total for Project 439339- 439339-6 - MPO ADVISOI Type of Work: TRANSPOF	RY COMMITTEE STAFF FY 2024/2025-2 RTATION PLANNING  Funding Source Federal 5  RY COMMITTEE STAFF FY 2026/2027-2 RTATION PLANNING	2025 \$800,000 \$800,000	\$800,000 <b>\$800,000</b>			202
439339-5 - MPO ADVISOI Type of Work: TRANSPOF Phase Planning Total for Project 439339- 439339-6 - MPO ADVISOI Type of Work: TRANSPOF Phase Planning	RY COMMITTEE STAFF FY 2024/2025-2 RTATION PLANNING  Funding Source Federal  5  RY COMMITTEE STAFF FY 2026/2027-2 RTATION PLANNING  Funding Source Federal	2025 \$800,000 \$800,000	\$800,000 <b>\$800,000</b>	2027	2028	202
439339-5 - MPO ADVISOI Type of Work: TRANSPOF Phase Planning Total for Project 439339- 439339-6 - MPO ADVISOI Type of Work: TRANSPOF Phase Planning Total for Project 439339-	RY COMMITTEE STAFF FY 2024/2025-2 RTATION PLANNING  Funding Source Federal  5  RY COMMITTEE STAFF FY 2026/2027-2 RTATION PLANNING  Funding Source Federal  6  RY COMMITTEE STAFF FY 2028/2029-2	2025 \$800,000 \$800,000 027/2028 UPWP	\$800,000 <b>\$800,000</b>	<b>2027</b> \$800,000	<b>2028</b> \$800,000	2029
439339-5 - MPO ADVISOR Type of Work: TRANSPOR Phase Planning Total for Project 439339- 439339-6 - MPO ADVISOR Type of Work: TRANSPOR Phase Planning Total for Project 439339- 439339-7 - MPO ADVISOR Type of Work: TRANSPOR	RY COMMITTEE STAFF FY 2024/2025-2 RTATION PLANNING  Funding Source Federal  5  RY COMMITTEE STAFF FY 2026/2027-2 RTATION PLANNING  Funding Source Federal  6  RY COMMITTEE STAFF FY 2028/2029-2 RTATION PLANNING  Funding Source Federal  Funding Source Federal  Funding Source  RY COMMITTEE STAFF FY 2028/2029-2 RTATION PLANNING  Funding Source	2025 \$800,000 \$800,000 027/2028 UPWP	\$800,000 <b>\$800,000</b>	<b>2027</b> \$800,000	<b>2028</b> \$800,000	2029
439339-5 - MPO ADVISOR Type of Work: TRANSPOR Phase Planning Total for Project 439339- 439339-6 - MPO ADVISOR Type of Work: TRANSPOR Phase Planning Total for Project 439339- 439339-7 - MPO ADVISOR Type of Work: TRANSPOR	RY COMMITTEE STAFF FY 2024/2025-2 RTATION PLANNING  Funding Source Federal  5  RY COMMITTEE STAFF FY 2026/2027-2 RTATION PLANNING  Funding Source Federal  6  RY COMMITTEE STAFF FY 2028/2029-2 RTATION PLANNING  Funding Source Federal  Funding Source Federal	2025 \$800,000 \$800,000 027/2028 UPWP 2025	\$800,000 \$800,000	2027 \$800,000 \$800,000	2028 \$800,000 \$800,000	



**Transportation Planning** 



July 1, 2024 through June 30, 2029

Florida Department of Transportation - District Three

#### **WAKULLA COUNTY**

Freight Logistics And Passenger Operations Program: Transit

#### 421366-3 - WAKULLA COUNTY SENIOR CITIZEN TRANSIT NON-URBANIZED AREA 5311

Type of Work: OPERATING/ADMIN. ASSISTANCE

Phase	Funding Source	2025	2026	2027	2028	2029
Operations	Federal	\$255,000	\$260,000	\$270,000	\$280,000	\$290,000
	Local	\$255,000	\$260,000	\$270,000	\$280,000	\$290,000
Total for Project 421366-3		\$510,000	\$520,000	\$540,000	\$560,000	\$580,000



Page 1

July 1, 2024 through June 30, 2029

Florida Department of Transportation - District Three

WAKULLA COUNTY	Highways
WARULLA COUNTY	nignways

#### 419315-2 - SR 369 (US 319) FROM (US 319) NB OFF RAMP TO S OF EAST IVAN ROAD

Type of Work: RESURFACING

Phase	Funding Source	2025	2026	2027	2028	2029
Construction	Federal	\$4,644,477			,	
	State	\$647,167				
Total for Project 419315-2		\$5,291,644				

#### 436751-1 - WAKULLA COUNTY TSMCA

Type of Work: TRAFFIC SIGNALS

Phase	Funding Source	2025	2026	2027	2028	2029
Operations	State	\$45,975	\$48,059	\$50,152		
Total for Project 436751-1		\$45,975	\$48,059	\$50,152		

#### 442951-1 - CR 372 SURF ROAD OVER OTTER CREEK RISE BRIDGE NO. 594049

Type of Work: BRIDGE REPLACEMENT

Phase	Funding Source	2025	2026	2027	2028	2029
Construction	Federal		\$7,926,251			
Environmental	Federal		\$200,000			
Right of Way	Federal	\$158,800				
Construction	Local		\$106,000			
Total for Project 442951-1		\$158,800	\$8,232,251			

## 448622-1 - WHIDDON LAKE RD FROM SR 61 (US319) CRAWFORDVILLE RD TO STOKLEY RD

Type of Work: RESURFACING

Phase	Funding Source	2025	2026	2027	2028	2029
Construction	State	\$573,832				
Total for Project 448622-1		\$573,832				

#### 451725-1 - DR. MLK JR MEMORIAL RD FROM REHWINKEL RD TO MALLARD POND CIRCLE

Type of Work: BIKE PATH/TRAIL

Phase	Funding Source	2025	2026	2027	2028	2029
Construction	Federal	'	\$826,367	,	'	
Total for Project 451725-1			\$826,367			

#### 453792-1 - SR 267 BLOXHAM CUTOFF ROAD TO SR 61 WAKULLA SPRINGS

Type of Work: WIDEN/RESURFACE EXIST LANES

Phase	Funding Source	2025	2026	2027	2028	2029
Construction	State			\$1,214,888		
Total for Project 453792-1				\$1,214,888		

FDOT

July 1, 2024 through June 30, 2029

Florida Department of Transportation - District Three

WAKULLA COUNTY Maintenance

436751-1 - WAKULLA COUNTY TSMCA

Type of Work: TRAFFIC SIGNALS

Phase	Funding Source	2025	2026	2027	2028	2029
Bridge/Roadway/Contract Maintenance	State				\$49,000	\$54,000
Total for Project 436751-1					\$49,000	\$54,000



November 21, 2023



#### AGENDA ITEM 7 B

## TRANSPORTATION ALTERNATIVES PROGRAM EVALUATION CRITERIA AND FUNDING GUIDANCE

Type of Item: Action

#### **S**TATEMENT OF ISSUE

This item seeks Board approval of updated evaluation criteria to be used in the review of applications associated with the current solicitation of Transportation Alternatives applications for the Fiscal Year (FY) 2026 – FY 2030 funding cycle. Additionally, the item seeks to update applicant guidance related to the maximum amount of funding that may be requested per project application.

## **CRTPA COMMITTEE ACTIONS**

The CRTPA's Technical Advisory Committee and Citizen's Multimodal Advisory Committee met on November 7 and both committees voted to recommend the CRTPA adopt the adopt the TA evaluation criteria as developed by the Transportation Alternatives Subcommittee and approve guidance to applicants limiting project funding requests to approximately twice the CRTPA's annual TA funding allocation.

## **RECOMMENDED ACTION**

Option 1: Adopt the updated TA evaluation criteria as developed by the CRTPA's

Transportation Alternatives Subcommittee and approve guidance to applicants limiting project funding requests to approximately twice the CRTPA's annual TA funding allocation.

#### **BACKGROUND**

The federal Transportation Alternatives Program was established with the July 6, 2012 signing of P.L. 112-141, the Moving Ahead for Progress in the 21st Century Act (MAP-21) by President Obama. Transportation Alternatives encompass a variety of smaller-scale transportation projects such as pedestrian and bicycle facilities, recreational trails, safe routes to school projects, community improvements such as historic preservation and vegetation management, and environmental mitigation related to stormwater and habitat connectivity.

For those Metropolitan Planning Organizations with a population greater than 200,000 (which includes the CRTPA), the agency must manage the competitive grant process, necessitating the creation of the CRTPA Transportation Alternatives Program (TAP). As a result, the CRTPA TAP

coordinates the solicitation and ranking of TA projects within the four-county capital region prior to provision of the ranked projects to the Florida Department of Transportation (FDOT) for funding consideration.

The CRTPA TAP solicits *new* applications biennially (every two years), consistent with Board direction. The most recent solicitation of new applications occurred in late 2021 and, as a result, the CRTPA recently initiated the solicitation of new applications.

Guiding the CRTPA TA Program is the CRTPA TA Subcommittee. The subcommittee, consisting of three (3) members from each of the CRTPA's two (2) committees (Citizens Multimodal Advisory Committee (CMAC) and Technical Advisory Committee (TAC)), reviews and recommends a ranking of the TA applications to the CRTPA Board.

The review of applications by the TA Subcommittee includes use of evaluation criteria that is adopted by the CRTPA Board. Ultimately, the projects are placed in recommended priority order on the agency's TA Project Priority List for CRTPA Board consideration and adoption (prior to submission to the FDOT).

#### **LATEST INFORMATION**

The 2021 passage of the <u>Bipartisan Infrastructure Law (BIL)</u> included changes to the TA Program. Such changes include increased funding to the program as the <u>BIL</u> nearly doubled funding for the Transportation Alternatives (TA) Set-Aside (from \$850 million annually for fiscal years 2018 through 2020 to an average annual amount of \$1.44 billion from 2022 through 2026).

Within the CRTPA region, this increase amounts to an approximate annual average of \$660,000 of TA funds over the next five years pursuant to funding estimates provided to the CRTPA by FDOT District 3. Previously, the CRTPA received approximately \$330,000 annually in TA funding exclusively dedicated to the CRTPA region.

Additional changes to the TA Program associated with the BIL include new language and guidance related to *equity*. Specifically, states are required to define "high need" communities and prioritize such communities in project selection. Furthermore, states are now authorized to use up to 5% of their TA funds for "administrative and technical assistance," making it easier for underserved and underrepresented communities to access the program.

Due to the above changes to the TA Program associated with the BIL, a re-evaluation of the CRTPA's TA Program occurred in order to ensure consistency. Specifically, changes related to the CRTPA's TA evaluation criteria and applicant funding guidance were identified to be required, as discussed on the following page.

## • **EVALUATION CRITERIA**

Due to the federal changes to the TA Program from the BIL related to the requirement that equity be a consideration in the review of projects, a reexamination of the CRTPA's adopted review criteria occurred on October 18 by the TA Subcommittee. The Subcommittee evaluated the existing criteria (adopted by the CRTPA in January 2020 (below):

#### **ADOPTED CRITERIA**

	Maximum Total Points	100
7	COMMUNITY SUPPORT	5
6	REGIONAL PLAN (Describe how the project relates to the adopted plans of the region)	5
5	PROJECT CONSTRUCTABILITY (Describe the project's constructibility related to environmental considerations, etc.)	10
4	PUBLIC BENEFIT (Describe how the project improves the public travel experience and travel options)	20
	, , , , , , , , , , , , , , , , , , , ,	
3	ACCESSIBILITY (Describe how the project contributes to enhanced mobility options for transp. disadvantaged)	20
2	CONNECTIVITY (Describe how the project facilitates or improves multimodal linkages)	20
1	SAFETY (Describe how the project will impove public safety for all transportation users)	20
	CRTPA TRANSPORTATION ALTERNATIVES EVALUATION CRITERIA*	MAXIMUM POINTS

After a review of the adopted criteria related to the new requirements regarding project selection, the Subcommittee recommended the following changes be made to the CRTPA's TA review criteria:

#### PROPOSED CHANGES TO CRITERIA

	CRTPA TRANSPORTATION ALTERNATIVES EVALUATION CRITERIA	MAXIMUM POINTS
1	SAFETY (Describe how the project will improve public safety for all transportation users including addressing documented safety concerns)	20
2	CONNECTIVITY (Describe how the project facilitates or improves multimodal linkages)	20
<del>3</del>	ACCESSIBILITY (Describe how the project contributes to enhanced mobility options for transp. disadvantage	<del>20</del>
3	EQUITY (Describe how the project addresses equity by improving access to traditionally underserved communities as determined by the U.S. Census. Such communities could include low-income residents, minorities, those with limited English proficiency, persons with disabilities, children, or older adults)	20
4	PUBLIC BENEFIT (Describe how the project improves the public travel experience and travel options_	20
	including benefits to the environment)	
<del>5</del>	PROJECT CONSTRUCTABILITY (Describe the project's constructibility related to environmental consideration	<del>10</del>
<u>6</u> 5	REGIONAL PLANS (Describe how the project relates to the adopted plans of the region)	<del>5</del> <u>10</u>
<u>7</u> 6	COMMUNITY SUPPORT	<del>5</del> <u>10</u>
	Maximum Total Points	100

The CRTPA TA Subcommittee recommended changes include the addition of a new criterion ("Equity") to meet the recent federal requirement that equity be considered in project selection. This proposed addition includes a related recommendation that the "Accessibility" criterion be removed. Although the "Accessibility" criterion included aspects related to equity, it did not fully address the issue of equity. The language proposed for use in the new "Equity" criterion is consistent with language in the <u>updated TA application</u> developed by the FDOT.

Other criteria changes recommended by the subcommittee include removal of the "Project Constructability" criterion as the subcommittee noted that if a project was not constructable it would be ineligible for TA funding consideration.

The following reflects the proposed changes to the CRTPA's TA evaluation criteria:

#### PROPOSED CRITERIA

	CRTPA TRANSPORTATION ALTERNATIVES EVALUATION CRITERIA *	MAXIMUM POINTS
1	<b>SAFETY</b> (Describe how the project will improve public safety for all transportation users including addressing documented safety concerns)	20
2	CONNECTIVITY (Describe how the project facilitates or improves multimodal linkages)	20
3	<b>EQUITY</b> (Describe how the project addresses equity by improving access to traditionally underserved communities as determined by the U.S. Census. Such communities could include low-income residents, minorities, those with limited English proficiency, persons with disabilities, children, or older adults)	20
4	<b>PUBLIC BENEFIT</b> (Describe how the project improves the public travel experience and travel options, including benefits to the environment)	20
5	REGIONAL PLANS (Describe how the project relates to the adopted plans of the region)	10
6	COMMUNITY SUPPORT	10
	Maximum Total Points	100
	* - Scheduled to be adopted at the November 21, 2023 CRTPA Meeting	

## FUNDING GUIDANCE

As discussed above, changes to the <u>Bipartisan Infrastructure Law (BIL)</u> include increased funding to the TA program. This increased funding almost doubles the anticipated TA funds for the CRTPA region to approximately \$660,000 annually over the next five years.

In <u>November 2021</u>, the CRTPA approved a policy that limited the maximum amount of funding for TA applicants to \$650,000 (which, at the time, reflected approximately two-years of CRTPA TA allocation). As a result of the recent proposed increase in dedicated CRTPA TA funding, staff is recommending that the CRTPA update the funding guidance to TA applicants limiting the maximum amount of TA funding that may be requested for a TA project to approximately twice the CRTPA's annual allocation (versus explicitly noting an amount).

## **NEXT STEPS**

The following provides the general timeline associated with the CRTPA's 2023/2024 TA Solicitation Cycle:

October 18 TA Subcommittee met to review and discuss TA evaluation review

November 1 CRTPA initiated call for new TA projects

November 7 CRTPA Committee Meetings that include consideration of changes to TA Program (criteria and funding guidance)

November 21 CRTPA Board meets to discuss/approve changes (criteria and funding guidance)

November 30 CRTPA Virtual Public Meeting Discussing TA Program

January 19 TA Applications Due

Feb/March CRTPA TA Committee reviews applications (using approved TA criteria) & recommends project ranking

Draft FY 2026 – FY 20230 TA Project Priority List developed for CRTPA Board adoption

#### **RECOMMENDED ACTION**

March

Option 1: Adopt the updated TA evaluation criteria as developed by the CRTPA's

Transportation Alternatives Subcommittee and approve guidance to applicants limiting project funding requests to approximately twice the CRTPA's annual TA funding allocation.

(Recommended)

Option 2: Provide other direction.



## **TOWN OF HAVANA RESOLUTION OF SUPPORT**

Type of Item: Action

#### **S**TATEMENT OF ISSUE

This item seeks approval of CRTPA Resolution #2023-11-7C (*Attachment 1*) to the Florida Department of Transportation (FDOT) supporting to the Town of Havana's desire to reduce the lanes of US 27 through downtown Havana.

## **RECOMMENDED ACTION**

Option 1: Adopt CRTPA Resolution #2023-11-7C supporting the Town of Havana's efforts to reduce the lanes of US 27 through downtown Havana.

## **HISTORY AND ANALYSIS**

In <u>February 2020</u>, the CRTPA approved a study ("The Town of Havana Main Street Assessment") that evaluated the feasibility of reducing the lanes of US 27 through downtown Havana (between 9th and 5th avenues) in order to improve the walkability of Main Street and minimize impacts of the roadway within the downtown area.

The assessment identified four alternatives including a recommended alternative (Alternative 4) which proposed three lanes (two northbound and one southbound) in order to maintain northbound capacity for evacuation purposes. The study identified that reducing the lanes on this portion of US 27 through downtown Havana from four lanes to two lanes would not adversely affect traffic flow.

The CRTPA was recently contacted by a consultant representative for the Town of Havana that is identifying downtown planning efforts funded by a State of Florida grant. Included in these efforts is a recommendation to reduce lanes on US 27 through downtown Havana, as desired by the Town. Specifically, the Town is seeking to reduce the total number of lanes from four to three with a single north and south bound lane that is divided by a shared left turn lane. More information related to the Town's desire to reduce lanes on US 27 is contained in a memorandum received on November 13, 2023 (see Attachment 2).

To that end, the CRTPA was requested to support the Town's request for lane reduction on US 27 in downtown and has developed a resolution for provision to the FDOT that supports the Town of Havana's efforts.

## **OPTIONS**

Option 1: Adopt CRTPA Resolution #2023-11-7C supporting the Town of Havana's efforts to reduce the lanes of US 27 through downtown Havana. (RECOMMENDED)

Option 2: Provide other direction.

## **ATTACHMENTS**

Attachment 1 - CRTPA Resolution #2023-11-7C Attachment 2 - Havana Memorandum

## CRTPA RESOLUTION 2023-11-7C

# A RESOLUTION OF THE CAPITAL REGION TRANSPORTATION PLANNING AGENCY (CRTPA) SUPPORTING THE TOWN OF HAVANA'S EFFORTS TO REDUCE TO THE NUMBER OF LANES ON US 27

Whereas, the Capital Region Transportation Planning Agency (CRTPA) is the organization designated by the Governor of Florida on August 17, 2004 together with the State of Florida, for carrying out provisions of 23 U.S.C. 134 (h) and (i)(2), (3) and (4); CFR 450.324, 326, 328, 330, and 332; and FS 339.175 (5) and (7); and

Whereas, the purpose of the Capital Region Transportation Planning Agency is to "Create an integrated regional multimodal transportation network that provides the most options for moving people and goods economically, effectively and safely while protecting the environment, promoting economic development and maintaining a high quality of life with sustainable development patterns"; and

Whereas, the CRTPA adopted in February 2020 the Town of Havana Main Street Assessment that identified that reducing lanes on US 27 through downtown Havana from four lanes to two lanes does not adversely affect traffic flow.

## NOW, THEREFORE LET IT BE RESOLVED BY THE CAPITAL REGION TRANSPORTATION PLANNING AGENCY THAT:

The CRTPA supports efforts by the Town of Havana to reduce the total number of lanes on US 27 from 6<sup>th</sup> Avenue to 9<sup>th</sup> Avenue from four to three. These improvements would consist of a single south bound lane, a single north bound lane divided by a shared left turn lane.

Passed and duly adopted by the Capital Region Transportation Planning Agency on this 21st day of November 2023.

Attest:	Capital Region Transportation Planning Agency
	Ву:
	Rick Minor, Chair
Greg Slay, Executive Director	



## **MEMORANDUM**

DATE: November 13, 2023

To: Greg Slay, Executive Director, CRTPA

cc: Kendrah Wilkerson, Town Manager, Havana Greg Burke, CRTPA Suzanne Lex, CRTPA

FROM: Justin Ford, P.E.

SUBJECT: US 27 Lane Reductions - Town of Havana, Gadsden County, FL

#### **BACKGROUND**

In 2022, the Town of Havana received funding from the Florida Dept. of Economic Opportunity (now FloridaCommerce) to complete the planning efforts for improvements to their downtown area. As the economic center of the community, improvements to this area were deemed critical to ensure the commercial viability of the area into the future. Through this funding, the Town was able to procure Dewberry Engineers to complete a study of the area, meet with stake holders and develop a Feasibility study of the desired improvements. The outcome of the feasibility study resulted in three primary areas of focus, the pedestrian safety/experience along US 27, hardscape improvements within the designated downtown area, and utility and drainage upgrades to the area.

As part of Dewberry's due diligence, a coordination call was held with representatives from the CRTPA to discuss options for improvements along US 27 in Havana, from 6th Ave to 9th Ave. During that call Dewberry was made aware of a study completed by RS&H in the fall of 2019 that evaluated lane reductions within the area of concern. The recommendations outcome of the study was to reduce the total lanes from four to three, a single south bound lane and two north bound lanes. This would allow for greater separation between pedestrians and passing motor vehicles. The CRTPA subsequently voted in February of 2020 to support the project.

Based on this information, Dewberry carried this recommendation forward in the draft feasibility report that was presented to the Town Council on August 29, 2023. During that meeting, several members of the Council noted concerns about left turning movements, and subsequent delays for the southbound traffic. It was requested the Dewberry consider the option of single southbound and northbound lanes, divided by a shared left turn lane.

Following that meeting Dewberry prepared a conceptual layout of the proposed adjustments for consideration by FDOT and the CRTPA. Preliminary discussions were also held with Colby Cleveland from FDOT, District 3 as well as a follow-up conversation with CRTPA staff (Greg Slay, Greg Burke, and Suzanne Lex). Through those conversations it appears that there may some willingness by FDOT to allow the desired lane reductions.

#### **ANALYSIS**

The proposed improvements come with a series of challenges that must be overcome in order to realize the desired outcome, which is the reduction of the roadway from four existing lanes to three lanes, single north and south bound lanes divided by a shared left turn lane. First, FDOT has clearly indicated that no funding has been allocated for this project, and that if the project were to move forward in the near future, the Town of Havana would be required to support the project financially. The Town understands that challenge and will proactively seek funding sources for these improvements, along with the other improvements identified by the Feasibility Study.



## **MEMORANDUM**

Additionally, the concern regarding capacity reductions to a critical evacuation route have been considered. This concern is based upon the need for a northern evacuation route for residents south of Havana, including Tallahassee/Leon County in the event of a storm or other threat. The Town proposes that in those instances that the shared left turn lane be designated as a north bound lane, and if the need demands, all three lanes be allocated as a north bound evacuation route.

#### **REQUESTED ACTION**

To support the Town of Havana's efforts to improve the downtown experience for residents and visitors, the Town is formally requesting the support of the CRTPA in the form of Board action to recommend FDOT's approval of the modifications to US 27 from 6<sup>th</sup> Ave to 9<sup>th</sup> Ave, reducing the total number of lanes from four to three. These improvements would consist of a single south bound lane, a single north bound lane divided by a shared left turn lane. A concept drawing of these improvements is included as **Attachment A**. A definite timeline for these improvements has not been established; however, having the approval of FDOT for the conceptual modifications will aid in the effort to secure design, permitting and construction funding for the project.





GADSDEN



## **ELECTION OF CHAIR AND VICE CHAIR**

Type of Item: Action

## **STATEMENT OF ISSUE**

The Capital Region Transportation Planning Agency (CRTPA) members annually elect a new Chair and Vice-Chair to serve for the upcoming calendar year. The current positions are held by Commissioner Rick Minor as Chair and Commissioner Quincee Messersmith as Vice Chair. Staff is seeking the approval of a new Chair and Vice Chair to serve for calendar year 2024.

## **RECOMMENDED ACTION**

Option 1: Elect a Chair and Vice Chair

## **HISTORY AND ANALYSIS**

Section IV, CRTPA By-laws provides the following guidance regarding the annual selection of the Chairperson and Vice Chairperson of the CRTPA:

#### "C. Officers and Duties

- The CRTPA Board shall hold an annual organizational meeting no later than the last Board meeting of the calendar year for the purpose of electing the following officers from its voting membership:
  - Chairperson
  - Vice-Chairperson
  - Representative to the Florida Metropolitan Planning Organization Advisory Council
  - Alternate representative to the Florida Metropolitan Planning Organization Advisory Council

The Chairperson and Vice-Chairperson shall be members of different member governments."

The following provides a listing of the members who have served as the CRTPA's most recent Chair and Vice-Chair:

YEAR	CHAIR	VICE CHAIR
2023	Commissioner Minor	Commissioner Messersmith
2022	Commissioner Dozier	COMMISSIONER BARFIELD
2021	Commissioner Matlow	Commissioner Dozier
2020	Commissioner Merritt	Commissioner Matlow
2019	COMMISSIONER VIESBESIE	COMMISSIONER MERRITT
2018	Commissioner Maddox	COMMISSIONER VIESBESIE

## **OPTIONS**

Option 1: Elect a Chair and Vice Chair

(RECOMMENDED)

Option 2: Provide other direction



## **ELECTION OF MPOAC REPRESENTATIVE AND ALTERNATE**

Type of Item: Action

## **STATEMENT OF ISSUE**

This item seeks the election of a CRTPA member to serve as representative on the Florida Metropolitan Planning Organization Advisory Council (MPOAC) Governing Board as well as a representative to serve as the alternate.

## RECOMMENDED ACTION

Option 1: Elect a MPOAC Representative and Alternate.

## **HISTORY AND ANALYSIS**

Chapter 339.175, Florida Statutes, requires that each Florida MPO elect one of its members to serve on the Florida Metropolitan Planning Organization Advisory Council Governing Board. Florida Statutes also require each MPO to elect one of its members as an alternate member, to serve in the absence of its appointee.

Pursuant to CRTPA By-Laws, the CRTPA's Metropolitan Planning Organization Advisory Council (MPOAC) representative serves a 3-year term. Currently, Commissioner Nick Maddox serves as MPOAC representative with Commissioner Richardson serving as the alternate.

#### **OPTIONS**

Option 1: Elect a MPOAC Representative and Alternate.

(RECOMMENDED)

Option 2: Provide other direction.



## AGENDA ITEM 10 A

## **FUTURE MEETINGS**

TYPE OF ITEM: CRTPA Information

Meeting Date	Meeting Type	Location
December 19 (Tuesday)	Board Meeting	Tallahassee City Hall, Commission Chambers, 2 <sup>nd</sup> Floor, 1:30 pm – 4:00 pm



## **COMMITTEE ACTIONS**

(TECHNICAL ADVISORY COMMITTEE & CITIZENS MULTIMODAL ADVISORY COMMITTEE)

Type of ITEM: CRTPA Information

## STATEMENT OF ISSUE

This item provides information on the activities of the CRTPA's Technical Advisory Committee (TAC) and the Citizens Multimodal Advisory Committee (CMAC).

**TAC and CMAC:** The committees each met on November 7, 2023, and took action on the following:

## Minutes of the September 5, 2023, Committee Meetings

• TAC Action: Approved.

• **CMAC Action:** Approved.

## **Unified Planning Work Program (UPWP) Amendment**

• TAC Action: Recommended Approval.

• **CMAC Action:** Recommended Approval.

## Fiscal Year (FY) 2024 - FY 2028 Transportation Improvement Program (TIP) Amendment

• TAC Action: Recommended Approval.

• **CMAC Action:** Recommended Approval.

## **Regional Trails Project Priority List Amendment**

• TAC Action: Recommended Approval.

• **CMAC Action:** Recommended Approval.

## **Technical Advisory Committee 2024 Calendar**

• TAC Action: Approved.

• **CMAC Action:** Approved.

## **CRTPA Transportation Alternatives Program**

• TAC Action: Recommended Approval.

CMAC Action: Recommended Approval.

#### **Election of Year 2024 Chair and Vice Chair**

- **TAC Action:** Melissa Corbett was elected Chair and Ronnie Shelly will continue to serve as Vice Chair.
- **CMAC Action:** Chad Hanson and Marcus Thompkins will continue to serve as Chair and Vice-Chair, respectively.

November 21, 2023



## AGENDA ITEM 10 C

## **CORRESPONDENCE**

Type of Item: Information

The following correspondence has been sent or received by the CRTPA subsequent to the last CRTPA meeting:

- CRTPA letter of support to the City of Tallahassee associated with a grant application seeking funding for the Multi-modal Transportation Across Tracks Project related to the Reconnecting Communities and Neighborhoods Grant Program (*Attachment 1*).
- CRTPA letter of support to the Blueprint Intergovernmental Agency associated with a grant application seeking funding for Tharpe Street related to the Reconnecting Communities and Neighborhoods Grant Program (*Attachment 2*).
- CRTPA email correspondence to the Florida Department of Transportation, District 3, related to CRTPA support for the use of Urban Attributable funds for the addition of sidewalks associated with an upcoming resurfacing project in Gadsden County (*Attachment 3*).



September 18, 2023

Steve Shafer, General Manager
City of Tallahassee – Underground Utilities & Public Infrastructure
2602 Jackson Bluff Road
Tallahassee, Florida 32304

RE: Reconnecting Communities and Neighborhoods Grant Program and the Connecting Tallahassee: Multi-modal Transportation Across Tracks Project

Dear Mr. Shafer:

On behalf of the Capital Region Planning Agency (CRTPA), I am pleased to support the City of Tallahassee's application for the Reconnecting Communities and Neighborhoods Grant Program and the Connecting Tallahassee: Multi-modal Transportation Across Tracks Project.

As the regional transportation planning agency for Florida's capital region, the issue of connectivity in the transportation system is one of top importance to the CRTPA. Development of an integrated regional multimodal transportation network requires ensuring users of all modes of transportation are provided safe access to the transportation system.

We understand that the City of Tallahassee is seeking this grant funding for the planning of multi-modal transportation infrastructure to create pedestrian and bicycle connectivity across the railroad tracks that divide the city. The project will concentrate on the Mabry Manor Neighborhood, an area of persistent poverty, and surrounding areas to improve the multimodal connectivity of the Mabry Street and the Eisenhower Street railroad crossings. The project will also include planning efforts to improve the walkability and safety throughout the neighborhoods directly north and south of the tracks to mitigate the dividing infrastructure. Through this project, the two sides of the railroad tracks will be united and access to the amenities on the associated sides expanded to all.

It is our belief that the project you have identified will be a great benefit to the capital region.

Sincerely,

Greg Slay, AICP Executive Director



September 20, 2023

Pete Buttigieg, Secretary
U.S. Department of Transportation
1200 New Jersey Ave., SE
Washington, DC 20590

Dear Secretary Buttigieg:

On behalf of the Capital Region Transportation Planning Agency (CRTPA), I would like to express my agency's strong support for the Blueprint Intergovernmental Agency's application for Reconnecting Communities and Neighborhoods (RCN) Program funding for Tharpe Street.

As the regional transportation planning agency for Florida's capital region, the issue of safety in the transportation system is one of top importance to the CRTPA. Development of an integrated regional multimodal transportation network requires ensuring users of all modes of transportation are safe.

To that end, within the CRTPA region, one roadway has been consistently identified as a high priority for needed safety improvements for pedestrians and cyclists: Tharpe Street. This roadway is a local road under the jurisdiction of Leon County (County Road 158) and along a majority of the corridor there are minimal to no pedestrian or bicycle accommodations. As a result, multimodal access to daily destinations including employment, healthcare, grocery stores, schools, recreation, and park space is limited.

The CRTPA has a strong interest in the improvement of the Tharpe Street corridor and supports Blueprint Intergovernmental Agency's commitment to much-needed improvements to the roadway. Such improvements will not only enhance roadway safety for all users but also the quality of life for those who reside along this corridor.

Thank you in advance for your consideration of this project. If you have any questions, please do not hesitate to contact me.

Sincerely,

Greg Slay, AICP Executive Director

## **ATTACHMENT 3**

From: Burke, Greg
To: Castells, Dustin

Cc: <a href="mailto:">"bryant.paulk@dot.state.fl.us"</a>; <a href="mailto:Slay, Greg">Slay, Greg</a>; <a href="mailto:Lex, Suzanne">Lex, Suzanne</a>; <a href="mailto:Kostrzewa, Jack">Kostrzewa, Jack</a>

Subject: 450812-1 SR 10 (US 90) from Madison Street to west of Quincy Creek (Gadsden County)

Date: Friday, September 22, 2023 3:35:00 PM

Good afternoon Dustin. Pursuant to our phone discussion on Monday related to the above resurfacing project and the CRTPA's request to include sidewalks on the northside, I have spoken with Greg Slay.

Based upon the discussion, Greg is supportive of the Department placing CRTPA SU funds for use in the construction of the referenced sidewalks associated with the resurfacing (specifically, from N. Malcom Street (also shown as Ulacolm Street) to the project's eastern limits). I believe we discussed that the cost was approximately \$250,000 for 2000' of sidewalks and that the project is scheduled for construction in FY 27.

Thank you for coordinating with us on this issue.

Sincerely,

Greg T. Burke, AICP
Planning Manager
Capital Region Transportation Planning Agency
850/891.8626
www.crtpa.org

November 21, 2023



## **AGENDA ITEM 10C**

## **UTILIZATION REPORT Q4 FY 23**

Type of ITEM: Information

A status report on the Quarter 4 (April - June) Fiscal Year 2023 Unified Planning Work Program budget utilization is provided for the following:

- CRTPA Budget Report PL Funds (Attachment 1)
- CRTPA Budget Report SU Funds (Attachment 2)
- CRTPA Budget Report CM Funds (Attachment 3)
- CRTPA Budget Report FTA Funds (Attachment 4)

Unified Planning Work Program - Fiscal Years 2022		G2782 (PL4)	In	nvoice Period:		ID# 439323-4-14-01 /01/23 - 06/30/23		
EXPENDITURE CATEGORY AND DESCRIPTION		2022/2023 FHWA (PL)		2022/2023 FHWA (PL)		2022/2023 FHWA (PL)		2022/2023 FHWA (PL)
		Budgeted Amount		Previous Payments		Current Cost (Q4)		Remaining Balance
ersonnel Services Galaries and Fringe		\$ 150,565.0	n ć	150,565.00	ć	_	\$	-
Sub Total:		\$ 150,565.0				-	\$	
Consultant Services		\$ 150,505.0	0 \$	150,565.00	Ş		Ş	
							\$	
Contract/Consultant Services		\$ 19,500.00	0 4	756.25	ċ	687.50		18,056.25
7 Professional Services WCOT								
12 Professional Services Audit		\$ 22,500.00			\$	2,000.00		20,500.00
16 Professional Services Legal		\$ 39,000.00 \$ 81,000.00			\$	4,241.00 6,928.50		21,574.50 60,130.75
oub Total: Travel/Training		\$ 81,000.00	0 \$	13,940.75	۶	0,926.30	۶	00,130.73
		\$ 18,500.00	0	5,623.17	ć	2,098.26	ė	10.778.57
ravel/Training				,		2,098.26		10,778.57
ub Total:		\$ 18,500.00	0 \$	5,623.17	Ş	2,098.20	Ş	10,778.57
Direct Expenses		¢ 62,000,0	_	20.405.45	4	244645	^	40.450.40
Operational Expenses (Telephone/Insurance)		\$ 62,800.0		20,195.45		2,146.15		40,458.40
Computer Software		\$ 5,000.00		2,639.40		84.23		2,276.37
Staff Services		\$ 76,941.0		54,787.56		17,603.04		4,550.40
Sub Total:		\$ 144,741.0	U Ş	77,622.41	>	19,833.42	>	47,285.17
Supplies and Equipment		ć 7.500.0	0	0.400 - 1	ć	222.12	ć	2 020 07
Office Supplies		\$ 7,500.00		3,436.84		233.19		3,829.97
Computer Equipment		\$ 5,500.00				-	\$	0.07
Sub Total:		\$ 13,000.00				233.19		5,886.10
otal:		\$ 407,806.0	v Ş	254,632.04	\$	29,093.37	\$	124,080.59
		Task 2.0 - Data Col	lectic	on				
		2022/2023 FHWA (PL)		2022/2023 FHWA (PL)		2022/2023 FHWA (PL)		2022/2023 FHWA (PL)
EXPENDITURE CATEGORY AND DESCRIPTION		Budgeted Amount		Previous Payments		Current Cost (Q4)		Remaining Balance
ersonnel Services		Budgeted Amount	_	Frevious Fayillelits		Current Cost (Q4)		Remaining Dalance
Salaries and Fringe		\$ 51,000.0	n s	51,000.00	Ś		\$	
salaries and rinige	Sub Total:			· · · · · · · · · · · · · · · · · · ·	\$		\$	
Consultant Services	Sub Total.	31,000.00	ر 0	31,000.00	Y		Ÿ	
Contract/Consultant Services		\$ -	\$	_	\$	-	¢	
contract/ consultant services	Sub Total:				\$	-	\$	
Direct Expense	Sub Total.	,	Ş	•	Ş		۶	
•		\$ 3,989.0	0 6	3,791.67	ć		\$	197.33
Fransportation Data Mangement	Sub Total:						\$	197.33
	Total:							197.33
	iotai.	7 34,363.00	<b>,</b>	34,731.07	7		7	157.33
		Task 3.0 - Long Range	Plan	nning				
EVENIDITURE CATECORY AND DESCRIPTION		2022/2023 FHWA (PL)		2022/2023 FHWA (PL)		2022/2023 FHWA (PL)		2022/2023 FHWA (PL)
EXPENDITURE CATEGORY AND DESCRIPTION		Budgeted Amount		Previous Payments		Current Cost (Q4)		Remaining Balance
ersonnel Services								
alaries and Fringe		\$ 53,284.0	0 \$	33,284.00	\$	2,593.60	\$	17,406.40
•	Sub Total:				\$	2,593.60	\$	17,406.40
onsultant Services								
ontract/Consultant Services		\$ -	\$	-	\$	-	\$	-
,	Sub Total:				\$		\$	
	Total:		0 \$	33,284.00		2,593.60		17,406.40
		Task 4.0 - Short-Range	Plar	nning				
EXPENDITURE CATEGORY AND DESCRIPTION		2022/2023 FHWA (PL)		2022/2023 FHWA (PL)		2022/2023 FHWA (PL)		2022/2023 FHWA (PL)
		Budgeted Amount		Previous Payments		Current Cost (Q4)		Remaining Balance
ersonnel Services								
laries and Fringe		\$ 57,205.0	0	33,887.48	\$	613.86	\$	22,703.66
	Sub Total:	\$ 57,205.00	0 \$			613.86		22,703.66
onsultant Services								
ontract/Consultant Services		\$ -	\$	-	\$	-	\$	
	Sub Total:				\$	-	\$	-
ther Direct Expenses								
							ć	
		\$ -	-   5		- 5	-		
	Sub Total		\$			-		
•	Sub Total:	\$ -	\$	-	\$	-	\$	22,703.66
IP Software	Sub Total: Total:	\$ -	\$	-	\$		\$	22,703.66

Unified Planning Work Program - Fiscal Years 202	2/23-2023/24						ID# 439323-4-14-01	-	ontract# G2782 (PL FUNDS) (
	Invoice #:	G27			voice Period:	01	/01/23 - 06/30/23		
			Task 5.0 - Mobility Pla	nni					
EXPENDITURE CATEGORY AND DESCRIPTION			2022/2023 FHWA (PL)		2022/2023 FHWA (PL)		2022/2023 FHWA (PL)		2022/2023 FHWA (PL)
Developed Complete			Budgeted Amount		Previous Payments		Current Cost (Q4)		Remaining Balance
Personnel Services		٨	CF 204 00		F7 724 F4	^		^	7.572.40
Salaries and Fringe		\$	65,304.00	^	57,731.51			\$	7,572.49
Consultant Services	Sub Total:	\$	65,304.00	\$	57,731.51	\$	-	\$	7,572.49
5.0 Contract/Consultant Services Support Task 5 Activities		\$		Ś		Ś	-	\$	_
5.7 Tallahassee to Havana Trail Feasibility Study		\$	26,000.00	•	24,985.25	-		\$	1,014.75
5.8 SR267 Bloxham Cutoff Trail Feasibility Study		\$	20,000.00	\$	24,363.23	\$		\$	1,014.75
5.20 Congestion Management Plan Update		\$	71,000.00		7,579.47		43,461.22	-	19,959.31
		\$	71,000.00	\$	7,575.47	\$	45,401.22	\$	19,939.31
5.26 Other Mobility Studies TBD	Sub Total:		97,000.00		32,564.72	\$	43,461.22	_	20,974.06
	Total:		162,304.00		90,296.23		43,461.22		28,546.55 B
	Total:	Ą	102,304.00	Ą	50,250.25	Ą	43,401.22	Ģ	20,340.33
			Task 6.0 - Public Involv	eme	ent				
		:	2022/2023 FHWA (PL)		2022/2023 FHWA (PL)		2022/2023 FHWA (PL)		2022/2023 FHWA (PL)
EXPENDITURE CATEGORY AND DESCRIPTION			Budgeted Amount		Previous Payments		Current Cost (Q4)		Remaining Balance
Personnel Services									
Salaries and Fringe		\$	47,357.00		11,327.61			\$	36,029.39
	Sub Total:	\$	47,357.00	Ś	11,327.61	Ś		\$	36,029.39
Consultant Services					,				· ·
Contract/Consultant Services		Ś		\$		\$		\$	-
	Sub Total:	\$		Ś		Ś		\$	-
	Total:	\$	47,357.00	\$	11,327.61	\$	-	\$	36,029.39
							,		
			Task 7.0 - Special Pro	ject		_			
EXPENDITURE CATEGORY AND DESCRIPTION			2022/2023 FHWA (PL)		2022/2023 FHWA (PL)		2022/2023 FHWA (PL)		2022/2023 FHWA (PL)
			Budgeted Amount		Previous Payments		Current Cost (Q4)		Remaining Balance
Personnel Services									
Salaries and Fringe		\$	65,383.00		44,540.74			\$	20,842.26
	Sub Total:	\$	65,383.00	\$	44,540.74	\$		\$	20,842.26
Consultant Services									
7.0 Consultant Support Task 7 Activities		\$		-		\$		\$	-
7.1 Telecommute Study		\$		\$		\$		\$	-
7.2 Regional Freight Study		\$	-	\$		\$	-	\$	-
7.3 Other Moobility Studies (TBD)		\$		\$	-	\$	-	\$	-
7.4 SS4A Safety Action Plan		\$	-	\$	-	\$	-	\$	-
7.2 Regional Freight Study		\$	-	\$	-	\$	-	\$	-
	Sub Total:		-	\$	-	\$	-	\$	-
	Total:	_	65,383.00	\$	44,540.74	\$	-	\$	20,842.26
	g Adjustment	\$	0.01						
G 2782 PL-4		\$	848,328.00	Ś	522.759.77	Ś	75.762.05	Ś	249.806.18
GRAND TOTAL EXPENDITURE DETAIL:		т.	2 12,220.00	-	,. 23		, . 32.00	-	,

Page 2 of 2

## **ATTACHMENT 2**

Unified Planning Work Program - Fiscal Years 2022	2/23-2023/2 <i>A</i>			FPID# 439323-4-14-02	Contract# G2782 (SU FUNDS)	Utilizatio
Offined Flamming Work Flogram - Fiscal Tears 2022		G2782 (SU-4)		1/01/23 -6/30/2023		
		Task 1.0 - Administrati		1/01/23 0/30/2023		
EXPENDITURE CATEGORY AND DESCRIPTION		2022/2023 FHWA (SU)	2022/2023 FHWA (SU)	2022/2023 FHWA (SU)	2022/2023 FHWA (SU)	
Personnel Services		Budgeted Amount	Previous Payments	Current Cost (Q4)	Remaining Balance	
		\$129,363.00	ć114 420 20	\$0.00	¢14 022 72	8
Salaries and Fringe	Sub Total:		\$114,430.28		\$14,932.72	
Canadana Candana	Sub rotal:	\$129,363.00	\$114,430.28	\$0.00	\$14,932.72	
Consultant Services		\$0.00	\$0.00	\$0.00	\$0.00	
Contract/Consultant Services		_		-	\$0.00	
1.7 Professional Services WCOT	-	\$0.00	\$0.00	\$0.00		
1.12 Professional Services Audit		\$0.00 \$0.00	\$0.00 \$0.00	\$0.00 \$0.00	\$0.00 \$0.00	
1.16 Professional Services Legal	Sub Total:	\$0.00		\$0.00	\$0.00	
Toward / Towards Inc.	Sub rotal:	\$0.00	\$0.00	\$0.00	\$0.00	
Travel/Training		ć0.00	ć0.00	¢0.00	ć0.00	
Travel/Training		\$0.00	\$0.00	\$0.00	\$0.00	
D'	Sub Total:	\$0.00	\$0.00	\$0.00	\$0.00	I
Direct Expenses		مد	Ac	A	#	I
Operational Expenses	-	\$0.00	\$0.00	\$0.00	\$0.00	I
Computer Software	-	\$0.00	\$0.00	\$0.00	\$0.00	I
Staff Services	0.1 =	\$0.00	\$0.00	\$0.00	\$0.00	1
	Sub Total:	\$0.00	\$0.00	\$0.00	\$0.00	
Supplies and Equipment						
		4	4	4		
	Sub Total:	\$0.00	\$0.00	\$0.00	\$0.00	
Total:		\$129,363.00	\$114,430.28	\$0.00	\$14,932.72	88
		Task 2.0 - Data Collect	ion			
				2022/2022 51114/4 (511)	2022/2022 5184/4 (611)	
EXPENDITURE CATEGORY AND DESCRIPTION		2022/2023 FHWA (SU)	2022/2023 FHWA (SU)	2022/2023 FHWA (SU)	2022/2023 FHWA (SU)	
Description of Complete		Budgeted Amount	Previous Payments	Current Cost (Q4)	Remaining Balance	
Personnel Services		¢20,000,00		¢0.00	Å7.426.60	
Salaries and Fringe	Cub Tabala	\$30,000.00	\$22,563.31	\$0.00	\$7,436.69	75
	Sub Total:	\$30,000.00	\$22,563.31	\$0.00	\$7,436.69	
Consultant Services		40.00	4	4		
Contract/Consultant Services	0.1 =	\$0.00	\$0.00	\$0.00	\$0.00	
	Sub Total:	\$0.00	\$0.00	\$0.00	\$0.00	
Direct Expenses						
2.7 Transportation Data Management		\$40,000.00	\$31,958.33	\$0.00	\$8,041.67	80
	Sub Total:	\$40,000.00	\$31,958.33	\$0.00	\$8,041.67	
	Total:	\$70,000.00	\$54,521.64	\$0.00	\$15,478.36	78
		Task 2.0. Lang Barras Bla				
		Task 3.0 - Long Range Pla		2022/2022 FUWA (CU)	2022/2022 50004 (518	
EXPENDITURE CATEGORY AND DESCRIPTION		2022/2023 FHWA (SU) Budgeted Amount	2022/2023 FHWA (SU)	2022/2023 FHWA (SU) Current Cost (Q4)	2022/2023 FHWA (SU)	I
Percannel Services		Buugeteu Amount	Previous Payments	current cost (Q4)	Remaining Balance	1
Personnel Services		\$30,000.00	\$29.441.32	\$0.00	\$558.68	
Salaries and Fringe	Sub Total:	\$30,000.00	\$29,441.32	\$0.00	\$558.68	98
Consultant Sorvices	Sub TOtal:	\$30,000.00	\$23,441.32	\$0.00	80.8ccç	l
Consultant Services		A0.00	60.00	An an	A a a a	l
Contract/Consultant Services	Cult To 1	\$0.00	\$0.00	\$0.00	\$0.00	I
	Sub Total:	\$0.00	\$0.00	\$0.00	\$0.00	
	Total:	\$30,000.00	\$29,441.32	\$0.00	\$558.68	98
		Tack 4.0 Chart Pages Pl	onning			l
		Task 4.0 - Short-Range Pla		2022/2022 FUWA (CU)	2022/2022 50004 (518	1
EXPENDITURE CATEGORY AND DESCRIPTION		2022/2023 FHWA (SU) Budgeted Amount	2022/2023 FHWA (SU) Previous Payments	2022/2023 FHWA (SU) Current Cost (Q4)	2022/2023 FHWA (SU) Remaining Balance	l
Personnel Services		Daagetea Amount	revious rayillelits	Carrent cost (Q4)	Remaining Dalance	
CISCINICI SCIVICES		\$0.00	\$0.00	\$0.00	\$0.00	1
		\$0.00	\$0.00	\$0.00	\$0.00	ł
	Sub Total:		\$0.00	\$0.00	\$0.00	
Salaries and Fringe	Sub Total:	ŞU.UU				
Salaries and Fringe Consultant Services	Sub Total:		A0.00	An an	A20.000.00	
Salaries and Fringe Consultant Services		\$30,000.00	\$0.00	\$0.00	\$30,000.00	
Salaries and Fringe  Consultant Services  Contract/Consultant Services	Sub Total:		\$0.00 \$0.00	\$0.00 \$0.00	\$30,000.00 \$30,000.00	
Salaries and Fringe  Consultant Services  Contract/Consultant Services  Other Direct Expenses		\$30,000.00 \$30,000.00	\$0.00		\$30,000.00	
Salaries and Fringe  Consultant Services  Contract/Consultant Services  Other Direct Expenses  TIP Software	Sub Total:	\$30,000.00 \$30,000.00 \$12,000.00	\$0.00 \$9,845.00	\$0.00	\$30,000.00 \$2,155.00	8:
Salaries and Fringe  Consultant Services  Contract/Consultant Services  Other Direct Expenses		\$30,000.00 \$30,000.00	\$0.00		\$30,000.00	8:

				Contract# G2782 (SU FUNDS)	
Unified Planning Work Program - Fiscal Years 2022/23-20223/24	22702 (CLL 4)	lander Berteil	FPID# 439323-4-14-02		
invoice #: C	G2782 (SU-4) I Task 5.0 - Mobility Plan	nvoice Period:	1/01/23 -6/30/2023		
	2022/2023 FHWA (SU)	2022/2023 FHWA (SU)	2022/2023 FHWA (SU)	2022/2023 FHWA (SU)	
EXPENDITURE CATEGORY AND DESCRIPTION	Budgeted Amount	Previous Payments	Current Cost (Q4)	Remaining Balance	
Personnel Services					
Salaries and Fringe	\$55,000.00	\$0.00	\$0.00	\$55,000.00	
Sub Total:	\$55,000.00	\$0.00	\$0.00	\$55,000.00	
Consultant Services					
5.0 Consultant Support Task 5 Activities	\$21,900.00	\$0.00	\$0.00	\$21,900.00	
5.7 Tallahassee Havana Trail Feasibilty Study	\$37,700.00	\$35,521.75	\$0.00	\$2,178.25	94
5.8 SR 267 Bloxham Cutoff Trail Feasibility Study	\$98,700.00	46,844.94	\$45,915.07	\$5,939.99	94
5.8.1 SR 267 Bloxham Cutoff Trail Feasibility Study Public Involvment	\$8,100.00	\$0.00	\$5,837.63	\$2,262.37	72
5.20 Congestion Management Plan Update	\$10,721.00	\$0.00	\$0.00	\$10,721.00	
5.26 Other Mobility Studies (TBD)	\$0.00	\$0.00	\$0.00	\$0.00	
Sub Total:	\$177,121.00	\$82,366.69	\$51,752.70	\$43,001.61	76
Total:	\$232,121.00	\$82,366.69	\$51,752.70	\$98,001.61	, ,
Totali.	¥202)22100	<b>402,300.03</b>	ψ32)/32.//0	<b>\$50,002.02</b>	
	Task 6.0 - Public Involve	ment			
	2022/2023 FHWA (SU)	2022/2023 FHWA (SU)	2022/2023 FHWA (SU)	2022/2023 FHWA (SU)	
EXPENDITURE CATEGORY AND DESCRIPTION	Budgeted Amount	Previous Payments	Current Cost (Q4)	Remaining Balance	
Personnel Services					
Salaries and Fringe	\$0.00	\$0.00	\$0.00	\$0.00	
Sub Total:	\$0.00	\$0.00	\$0.00	\$0.00	
Consultant Services	φοίου	φ0.00	<b>\$0.00</b>	φοιοσ	
Contract/Consultant Services	\$30,000.00	\$0.00	\$0.00	\$30,000.00	
Sub Total:	\$30,000.00	\$0.00		\$30,000.00	
Total:	\$30,000.00	\$0.00	\$0.00	\$30,000.00	0
Totali.	<b>430)000100</b>	Ų O.OO	Ţ0.00	φουροσίου	0.
	Task 7.0 - Special Proje	ects			
	2022/2023 FHWA (SU)	2022/2023 FHWA (SU)	2022/2023 FHWA (SU)	2022/2023 FHWA (SU)	
EXPENDITURE CATEGORY AND DESCRIPTION	Budgeted Amount	Previous Payments	Current Cost (Q4)	Remaining Balance	
Personnel Services					
Salaries and Fringe	\$0.00	\$0.00	\$0.00	\$0.00	
Sub Total:	\$0.00	\$0.00	\$0.00	\$0.00	
Consultant Services					
7.0 Consultant Support Task 7 Activities	\$24,000.00	\$0.00	\$0.00	\$24,000.00	
7.1 Telecommute Study	\$81,000.00	\$0.00	\$0.00	\$81,000.00	
7.2 Regional Freight Study	\$175,000.00	\$0.00	\$9,000.00	\$166,000.00	5
7.3 Other Moobility Studies (TBD)	\$0.00	\$0.00	\$0.00	\$0.00	,
7.4 SS4A Safety Action Plan	\$250,000.00	\$56,700.31	\$101,487.49	\$91,812.20	639
7.5 SS4A Safety Action Plan High Injury Network Safety Studies	\$208,523.00	\$0.00	\$0.00	\$208,523.00	03
7.6 Safe Routes to School Report Update	\$500,000.00	\$0.00	\$0.00	\$250,000.00	
Sub Total:	\$1,238,523.00	\$56,700.31	\$110,487.49	\$821,335.20	
Total:	\$1,238,523.00	\$56,700.31	\$110,487.49	\$1,071,335.20	139
G2782 SU-4	\$1,772,007.00	\$347,305.24	\$162,240.19	\$1,262,461.57	13.
* G2782 SU-4	91,772,007.00	Ç347,3U3.24	7102,240.13	71,202,401.37	
	\$1,772,007.00	\$347,305.24	\$162,240.19	\$1,262,461.57	
ADJUSTED GRAND TOTAL EXPENDITURE DETAIL : Page 2 of 2			Adjusted Total - Reduce by .01 de		

Unified Planning Work Program - Fiscal Years 2022/		G2782 (CM-4)	Invoice Period:	FPID# 439323-4-14-03 01/01/2023 - 6/30/2023	tract# G2782 (CM FUNDS)
		Task 1.0 - Administrat		<del></del>	
EXPENDITURE CATEGORY AND DESCRIPTION		2022/2023 FHWA (CM) Budgeted Amount	2022/2023 FHWA (CM) Previous Payments	2022/2023 FHWA (CM) Current Cost (Q4)	2022/2023 FHWA (CM) Remaining Balance
Personnel Services					
alaries and Fringe		\$0.00	\$0.00	\$0.00	\$0.00
	Sub Total:	\$0.00	\$0.00	\$0.00	\$0.00
onsultant Services					
ontract/Consultant Services		\$0.00	\$0.00	\$0.00	\$0.00
.7 Professional Services WCOT		\$0.00	\$0.00	\$0.00	\$0.00
12 Professional Services Audit		\$0.00	\$0.00	\$0.00	\$0.00
16 Professional Services Legal		\$0.00	\$0.00	\$0.00	\$0.00
	Sub Total:	\$0.00	\$0.00	\$0.00	\$0.00
ravel/Training					
ravel/Training		\$0.00	\$0.00	\$0.00	\$0.00
	Sub Total:	\$0.00	\$0.00	\$0.00	\$0.00
irect Expenses					
perational Expenses		\$0.00	\$0.00	\$0.00	\$0.00
omputer Software		\$0.00	\$0.00	\$0.00	\$0.00
taff Services		\$0.00	\$0.00	\$0.00	\$0.00
	Sub Total:	\$0.00	\$0.00	\$0.00	\$0.00
upplies and Equipment					
	Sub Total:		\$0.00	\$0.00	
otal:		\$ 0.00	\$0.00	\$ 0.00	\$ 0.00
		Task 2.0 - Data Collec	tion		
EXPENDITURE CATEGORY AND DESCRIPTION		2022/2023 FHWA (CM)	2022/2023 FHWA (CM)	2022/2023 FHWA (CM)	2022/2023 FHWA (CM)
EXPENDITURE CATEGORY AND DESCRIPTION		Budgeted Amount	Previous Payments	Current Cost (Q4)	Remaining Balance
ersonnel Services					
alaries and Fringe		\$0.00	\$0.00	\$0.00	\$0.00
	Sub Total:	\$0.00	\$0.00	\$0.00	\$0.00
onsultant Services					
Contract/Consultant Services		\$0.00	\$0.00	\$0.00	\$0.00
	Sub Total:	\$0.00	\$0.00	\$0.00	\$0.00
irect Expenses					
.7 Transportation Data Management		\$0.00	\$0.00	\$0.00	\$0.00
	Sub Total:	\$0.00	\$0.00	\$0.00	\$0.00
	Total:	\$0.00	\$0.00	\$0.00	\$0.00
		Tools 2.0 Januar Danier Di			
		Task 3.0 - Long Range Pla			
EXPENDITURE CATEGORY AND DESCRIPTION		2022/2023 FHWA (CM) Budgeted Amount	2022/2023 FHWA (CM) Previous Payments	2022/2023 FHWA (CM) Current Cost (Q4)	2022/2023 FHWA (CM) Remaining Balance
ersonnel Services					
alaries and Fringe		\$0.00	\$0.00	\$0.00	\$0.00
	Sub Total:	\$0.00	\$0.00	\$0.00	\$0.00
onsultant Services		φ5.00	\$3.00	Ç3.00	Ç5.00
ontract/Consultant Services		\$0.00	\$0.00	\$0.00	\$0.00
	Sub Total:	\$0.00	\$0.00	\$0.00	
	Total:	\$0.00	\$0.00	\$0.00	\$0.00
	101011	<b>70.00</b>	φοιος	γοιος	φυισο
		Task 4.0 - Short-Range Pl	lanning		
		2022/2023 FHWA (CM)	2022/2023 FHWA (CM)	2022/2023 FHWA (CM)	2022/2023 FHWA (CM)
EVDENDITURE CATEGORY AND DESCRIPTION			Previous Payments	Current Cost (Q4)	Remaining Balance
EXPENDITURE CATEGORY AND DESCRIPTION		Budgeted Amount			
		Budgeted Amount			
ersonnel Services		Budgeted Amount \$0.00	\$0.00	\$0.00	\$0.00
ersonnel Services	Sub Total:		\$0.00 \$0.00	\$0.00 \$0.00	
ersonnel Services alaries and Fringe	Sub Total:	\$0.00			
ersonnel Services alaries and Fringe onsultant Services	Sub Total:	\$0.00			\$0.00
ersonnel Services alaries and Fringe onsultant Services	Sub Total:	\$0.00 \$0.00 \$0.00	\$0.00	\$0.00	\$0.00
ersonnel Services alaries and Fringe onsultant Services ontract/Consultant Services		\$0.00 \$0.00 \$0.00	\$0.00 \$0.00	\$0.00 \$0.00	\$0.00
ersonnel Services alaries and Fringe onsultant Services ontract/Consultant Services ther Direct Expenses		\$0.00 \$0.00 \$0.00	\$0.00 \$0.00	\$0.00 \$0.00	\$0.00 \$0.00 \$0.00
ersonnel Services alaries and Fringe onsultant Services ontract/Consultant Services other Direct Expenses		\$0.00 \$0.00 \$0.00 \$0.00	\$0.00 \$0.00 \$0.00	\$0.00 \$0.00 \$0.00	\$0.00 \$0.00 \$0.00
Personnel Services Salaries and Fringe  Consultant Services Contract/Consultant Services Other Direct Expenses TIP Software	Sub Total:	\$0.00 \$0.00 \$0.00 \$0.00 \$0.00	\$0.00 \$0.00 \$0.00 \$0.00	\$0.00 \$0.00 \$0.00	\$0.00 \$0.00 \$0.00 \$0.00

Contract# G2782 (CM FUNDS)

Unified Planning Work Program - Fiscal Years 2022/23-20223/24

FPID# 439323-4-14-03 01/01/2023 - 6/30/2023

Invoice #: G2782 (CM-4)

Invoice Period:

Task 5.0 - Mobility Planning
------------------------------

Task 3.0 - Mounty Flamming										
EXPENDITURE CATEGORY AND DESCRIPTION		022/2023 FHWA (CM) Budgeted Amount	2022/2023 FHWA (CM) Previous Payments	2022/2023 FHWA (CM) Current Cost (Q4)	2022/2023 FHWA (CM) Remaining Balance					
Personnel Services										
Salaries and Fringe			\$0.00	\$0.00	\$0.00					
Sul	b Total:	\$0.00	\$0.00	\$0.00	\$0.00					
Consultant Services										
5.0 Consultant Support Task 5 Activities		\$0.00	\$0.00	\$0.00	\$0.00					
5.7 Tallahassee Havana Trail Feasibilty Study		\$0.00	\$0.00	\$0.00	\$0.00					
5.8 SR 267 Bloxham Cuutoff Trail Feasibility Study		\$0.00	\$0.00	\$0.00	\$0.00					
5.20 Congestion Management Plan Update		\$96,880.00	\$75,245.27	\$21,634.73	\$0.00					
5.26 Other Mobility Studies (TBD)		\$0.00	\$0.00	\$0.00	\$0.00					
Sul	b Total:	\$96,880.00	\$75,245.27	\$21,634.73	\$0.00					
	Total:	\$96,880.00	\$75,245.27	\$21,634.73	\$0.00					

#### Task 6.0 - Public Involvement

EXPENDITURE CATEGORY AND DESCRIPTION	2022/2023 FHWA (CM)	2022/2023 FHWA (CM)	2022/2023 FHWA (CM)	2022/2023 FHWA (CM)	
EXPENDITURE CATEGORY AND DESCRIPTION	Budgeted Amount	Budgeted Amount Previous Payments		Remaining Balance	
Personnel Services					
Salaries and Fringe	\$0.00	\$0.00	\$0.00	\$0.00	
Sub Total:	\$0.00	\$0.00	\$0.00	\$0.00	
Consultant Services					
Contract/Consultant Services		\$0.00	\$0.00	\$0.00	
Sub Total:	\$0.00	\$0.00	\$0.00	\$0.00	
Total:	\$0.00	\$0.00	\$0.00	\$0.00	

## Task 7.0 - Special Projects

EVENDITURE CATECORY AND DESCRIPTION	2022/2023 FHWA (CM)	2022/2023 FHWA (CM)	2022/2023 FHWA (CM)	2022/2023 FHWA (CM) Remaining Balance	
EXPENDITURE CATEGORY AND DESCRIPTION	Budgeted Amount	Previous Payments	Current Cost (Q4)		
Personnel Services					
Salaries and Fringe	\$ 0.00	\$0.00	\$0.00	\$0.00	
Sub Total:	\$ 0.00	\$0.00	\$0.00	\$0.00	
Consultant Services					
7.0 Consultant Support Task 7 Activities	\$0.00	\$0.00	\$0.00	\$0.00	
7.1 Telecommute Study	\$0.00	\$0.00	\$0.00	\$0.00	
7.2 Regional Freight Study	\$40,000.00	\$0.00	\$40,000.00	\$0.00	
7.3 Other Mobility Studies (TBD)	\$0.00	\$0.00	\$0.00	\$0.00	
7.4 SS4A Safety Action Plan	\$0.00	\$0.00	\$0.00	\$0.00	
Sub Total:	\$40,000.00	\$0.00	\$40,000.00	\$0.00	
Total:	\$40,000.00	\$0.00	\$40,000.00	\$0.00	
G2782 (CM-4)	\$136,880.00	\$75,245.27	\$61,634.73	\$0.00 <sup>1</sup>	
Page 2 of 2					

Capital Region Transportation Planning Agency									Utilization		
G2528 FY 2023 FTA - Sec. 5305(d)											
FINAL BILLING FOR CONTRACT G2528											
Bud	dget A	mount		vious ments	Cı	irrent Costs	Costs to I	Date		aining ance	
Task 1.0 - Administration											
Personnel	\$	60,630.28	\$	-	\$	60,630.28					100%
Direct Expense		\$ -				\$ -					
Total	\$	60,630.28	\$	-	\$	60,630.28	\$	-	\$	-	
Task 2.0 - Data Collection	\$	9,727.44	\$	-	\$	9,727.44					100%
Total	\$	9,727.44	\$	-	\$	9,727.44	\$	-	\$	-	
Task 3.0 - Long Range Planning	\$	4,990.43	\$	-	\$	4,990.43					100%
Total	\$	4,990.43	\$	-	\$	4,990.43	\$	-	\$	-	
Task 4.0 - Short Range											
Personnel	\$	16,426.16	\$	-	\$	16,426.16					100%
Total	\$	16,426.16	\$	-	\$	16,426.16	\$	-	\$	-	
Task 5.0 - Mobility Planning	\$	30,160.41	\$	-	\$	30,160.41					100%
Total	\$	30,160.41	\$	-	\$	30,160.41	\$	-	\$	-	
Task 6.0 - Public Involvement	\$	4,773.40	\$	-	\$	4,773.40					100%
Total	\$	4,773.40	\$	-	\$	4,773.40	\$	-	\$	-	
Task 7.0 - Special Projects	\$	17,783.89	\$	-	\$	17,783.89					100%
Total	\$	17,783.89	\$	-	\$	17,783.89	\$	-	\$	-	
TOTAL	\$	144,492.01	\$	-	\$	144,492.01	\$	-	\$	-	
TOTAL	\$	144,492.00	\$ -		\$	144,492.00	\$	-	\$	-	100%
Less .01 due to rounding Less .01 due to rounding											